BOARD OF COMMISSIONERS

AGENDA

JANUARY 5, 2014

CALL TO ORDER

CITIZENS TO ADDRESS THE COMMISSION

Curt Mize – Acquisition of Property for Park Expansion

RESOLUTIONS

Resolution to Acquire Certain Real Estate Property Located on Briarwood Road to Expand Parks Property (Deferred From December)
Resolution to Charge Off Debts in the Montgomery County Clerk's Office
Resolution to Transfer Data Collection Fee Reserve Fund Monies for the Purchase of Data Processing Equipment for the Sheriff's Office
Resolution Authorizing the Acceptance of Grant Funds From the Tennessee Department of Mental Health and Substance Abuse Services
Resolution to Dispose of Property Owned by the Clarksville-Montgomery County School System, Located at 633 Providence Boulevard, Clarksville, TN
Resolution Amending the Bylaws of the Clarksville-Montgomery County Sports Authority
Resolution to Convey a Sanitary Sewer Easement and Revise an Existing Sanitary Sewer Easement, Previously Conveyed, in Rotary Park to the City of Clarksville
Resolution Authorizing the Issuance, Sale, and Payment of Bond Anticipation Notes not to Exceed \$1,708,900
Resolution Authorizing the Issuance, Sale, and Payment of Bond Anticipation Notes not to Exceed \$500,000
Resolution of the Montgomery County Board of Commissioners Authorizing the Finance of a Morbark Tub Grinder Via a Capital Lease Agreement
Resolution of the Montgomery County Board of Commissioners Authorizing the Finance of a John Deere Dozier Via a Capital Lease Agreement
Resolution Increasing Funding Contribution for the Montgomery County Library

REPORTS

REPORTS FILED

ANNOUNCEMENTS

ADJOURN

RESOLUTION TO ACQUIRE CERTAIN REAL ESTATE PROPERTY LOCATED ON BRIARWOOD ROAD TO EXPAND PARKS PROPERTY

WHEREAS, Dorothy Richardson, owns certain real estate consisting of approximately 80 acres located on Briarwood Road, West of the Cumberland River, in Montgomery County, Tennessee, listed on Tax Map 66; Parcel 41; and

WHEREAS, the Montgomery County Parks Committee desires to acquire said real estate to expand parks property; and

WHEREAS, said parcel of real estate would provide additional acreage of park land to the citizens of Montgomery County; and

WHEREAS, the sales price for this parcel of real estate will be \$320,000.00; the Aspire Foundation agreeing to pay \$40,000.00 and the remaining \$280,000.00 will be paid by Montgomery County with \$180,000.00 from the General Fund balance and \$100,000.00 from the Capital Projects Fund balance; Montgomery County also paying the costs for a survey not to exceed \$10,000.00.

NOW, THEREFORE, BE IT RESOLVED by the Montgomery County Board of Commissioners assembled in Regular Session on this 13th day of January, 2015, that the County Mayor is authorized to sign all necessary documents to purchase the real estate at a price not to exceed \$320,000.00; with the Aspire Foundation paying \$40,000.00 leaving a balance of \$280,000.00 plus the costs for a survey not to exceed \$10,000.00, payable from the Montgomery County General Fund and Capital Projects Fund.

Sponsor Commissioner Approved

County Mayor

Duly passed and approved this 13th day of January, 2015.

Attested

Sam Hille Richardson To: Deed H. P. Richardson

U. S. Documentary \$ 10. Conta

FOR A VALUABLE CONSIDERATION, cash in hand paid, the receipt of which is hereby acknowledged, I, SAM HILLE RICHARDSON, do this day bargain, sell, transfer and convey unto H. P. RICHARDSON, his heirs and assigns forever, a onehalf (1/2) undivided interest in and to the following described real estate, situated in the 13th Civil District of Montgomery County, Tennessee, to-wit:

> A tract containing 28-1/4 acres and described as follows: Beginning at the southwest corner of Lot No. 4, on the north side or the L & N Railroad treatle, and runs westwardly along the north line of said trestle 84-1/2 poles to a point in a public road, thence with said public road north 20 east 14 poles to Phipps line in a ditch; thence with said ditch and line north 74-1/2 degrees east 97 poles to the northwest corner of Lot 3; thence along the west line of Lot 3 south 58-1/4 degrees east 12 poles to the southwest corner of the County Ferry Lot, also northwest corner of Lot 4; thence along the west line of Lot 4 and branch southwardly 88.7 poles, more or less, to the beginning.

Another tract containing 21 acres and described as follows: Beginning at low water mark on Cumberland River, in the south line of the L & N Railroad property and running up said river south 2 degrees west 18 poles to a stake; thence on a new line north 84 degrees west 128 poles, more or less, to a stake in Johnson's line at top of bluff; thence with Johnson's line north 40 poles, more or less, to a point in road and in the south line of the L & N Railroad property; thence eastwardly on a left curve 134 poles, more or less, to the beginning.

Another tract beginning at the southeast corner of the above mentioned tract of 21 acres and at low water mark of Cumberland River, and runs up said river south 2 degrees west 18 poles

290

THE LOUP OF STATE

PDF created with pdfFactory trial version www.pdffactory.com

to a stake; thence on a new line south 88-1/2 degrees west 128 poles, more or less, to a stake at top of bluff in Mrs. Phipps line; thence with said line north 11 degrees east 11.5 poles to a stake Johnson's southeast corner; thence with Johnson's line north 24-1/2 poles to a stake, the southwest corner of the 21 acre tract above mentioned; thence along the south line of the same south 84 degrees east 128 poles, more or less, to the beginning.

Another tract containing 21 acres and described as follows: Beginning at the southeast corner of the 21 acre tract above mentioned and at low water mark on Cumberland River and runs up said river south 2 degrees west 18 poles to a point in mouth of ditch; thence with ditch, south 81-1/2 degrees west 136 poles, more or less, to a stone at top of bluff, Mrs. Phipps' southeast corner; thence with her east boundary line north 11 degrees east 36 poles to a stake the southwest corner of the 21 acre tract above mentioned; thence along the south line of the same north 88-1/2 degrees east 128 poles, more or less, to the beginning.

The said four tracts are part of the same property described in a deed from Roland Phipps, et ux, et al, to O. G. Rawls, and wife, by deed recorded in Deed Book 114, page 307, Register's Office for Montgomery County, Tennessee; and this is also the same property described in a deed from O. G. Rawls and wife, to Douglas Merriwether dated December 30, 1953, and recorded in Deed Book 115, page 452, of said Register's Office.

This being the same real estate con'weyed to H. P. Richardson and Sam Hille Richardson by Douglas Merriwether, et ux, Deed Book 120, page 518, in the said Register's Office.

And being the same in which H. P. Richardson conveyed a one-half (1/2) interest to Sam Hilley Richardson as recorded in Deed Book 140, page 301, in said Register's Office.

Sam Hilley Richardson and Sam Hille Richardson is one and the same person.

TO HAVE AND TO HOLD unto H. P. RICHARDSON, a one-half

(1/2) undivided interest as an equal tenant in common, and to

291

PDF created with pdfFactory trial version www.pdffactory.com

2. 21 - 21 -

292

his heirs and assigns forever.

I COVENANT that I am lawfully seized and possessed of said real estate and have a good and lawful right to conveysaid interest; that it is unencumbered except for the 1965 taxes and I will forever warrant and defend the title to said real estate against the lawful claims of all persons whomsoever.

IN WITNESS WHEREOF, I have hereunto set my signature on this the $\sqrt[3]{\frac{d}{2}}$ day of April, 1965.

Vichardin

STATE OF TENNESSEE

Personally appeared before me, the undersigned, a Notary Public in and for said State and County, SAM HILLE RICHARDSON, the within named bargainor with whom I am personally acquainted and who acknowledged that he executed the within instrument for the purposes therein contained.

Witness my hand and seal of office on this the $22^{\frac{12}{2}}$ day of April, 1965.

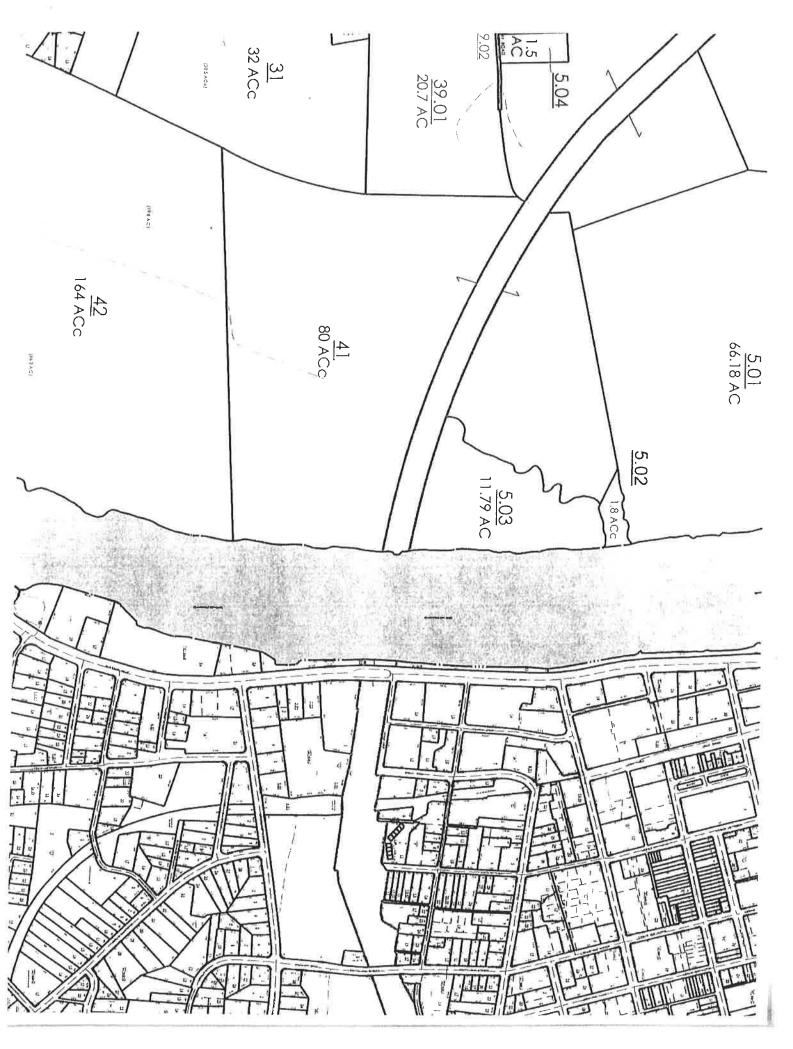
Mae Hunter Notary Public


My commission expires: 4/15/68

NOTAP NOTAP NOTAP NOTAP NOTAP NOTAP STATE TAX \$ _/. _ DEE 50c JOTAL \$ _ 2. 0. D PAD_ 47 - 27 1965 Foard Harris, Clarker

Received: April 27, 1965 at 3:00 P.M. Recorded: April 27, 1965 Note Book: A-3 Page 25 Charles O. Harrison, Register Irene Nesbitt, Deputy

PDF created with pdfFactory trial version www.pdffactory.com





Total Card / Total Parcel 183.878/ 183.878		186'LC 1100'	×		Datriot	USER DEFINED	in the second	- Arristante	TF City Tax: TF County Drive Id # 3.	ASR Map: 056	Fact Dist	Reval Dist. Year. LandReason.	CivilDistrict: 13 Ratio: 25%		1.1		f STAFF						e Notes	0	35	01	6(FULL MKT AC CALCUL	127 940	2015
	USE VALUE: 127 ASSESSED: 31	Iser Ac	GIS Ref	GIS Ref	Insp Date	!43536!	Date Time		05/01/14 09:58:53	43536				MATION		Staf 03	Sta					「「「「「「「」」」」	J Fact Use Value	.81 67,159		4	81 1,309 81 2,305			55.929 Total: 1	
		Description		Entered Lot Size	Total Land: 80 Land Unit Type: AC	000 Date	10/24/2013 9/22/2008	1/1/2010 1/1/2010 1/1/2010	1742008 1742008 1742007	PATACCT.	Notes			ACTIVITY INFORMATION	Date	11/10/2008	9/22/2008					Sign:	ed Alt % Spec	CODO	2136 81	1400.81	719 84	412.81	163.878 1	183.878 Sol Credit	scottie
Montaomery County	CLARKSVILLE, 37040	Total Value Lev			Parcet: N/A Land U	Parcel ID 066 041.00 000 Assect Value Notes 31 987 Year End Poll	24,600 Year End Roll 24,600	24.600 24.600	20,175 20,175 20,175	000 - MONTGOMERY COUNTY	Ves No				Comment								Influ 3 % Appraised						183,	Total:	
1 of 1 CARD		Land Value Tota 127,949		127,949	n	Total Value Ass 183 878	270.000 270,000 270.000 98,400 270.000 98,400								Fed Code F. Descrip								Influ 1 % Influ 2 % Code: % Code: %	83		MKT FAC 83	MKT F4C 83 MKT F4C 83		FLOOD 2 -25	Z01	Database: AssessPro - MontgomeryLive
FutureYear	×	alue Yard Items			Total Value per SQ unit /Card:N/A	۳,	0 80, 270 0 80, 270 0 80 270	80 0 0 0 0 0	80 80	TAX DISTRICT	12/31/1965				Amount C/O Last Visit								Neigh Neigh Neigh Ir	L L L L	6	9	5 5	Ê	5	Parcel LUC: AGR AGRICULTURAL Prime NB DescINBC 201	4
000 PLSI Fut	SU	B0,000 Building Value		80.000 80.000	t l	· .	59 54 55	+		-	V14-119				Descrip								Base Unit Adj Value Price Adj	0 0.		0 0 0 0 00 201	00		22,358	GR AGRICULTURAL	Disclaimer. This Information is believed to be correct but is subject to change and is not warranteed. PDF created with pdfFactory trial version www.pdffactory.com
041.00 (Parcel F	IN PROCESS APPRAISAL	AGRI		Total Cand Total Parcel	Source: Ma	Tax Yr Use 0	2013 AGRI FV 2012 AGRI FV 2011 AGRI FV	AGRI	2005 AGRI FV 2007 AGRI FV	TRANSFER INFORMATION				NG	Late Number	UQ							Land Type Lactor V		CROP	KULATION WOODI ≜ND 5	2 CINCLOOM	WOODLAND 2	ACRE RDF FULL MKT AC	Parcel LUC: A	ect but is subject to
	Direction/Street	1D	Unit er			Own Occ: Type: AGRICUL							al# Color			% Item Code Description 00 water 1 Public		Electri 1 Public	CAMPIC		Gaer ID Nona		Depth / Unit Type	45A	456				ACRE RDF F	Total SF/SM: 3484800	elieved to be corr actory trial v
Group		BRIARWOO	OWNERSHIP Owner 1: RICHARDSON DOROTHY Owner 2: RICHARDSON KATHERINE	ANI EV I N		Crity	NEK		Critry	ESCRIPTION			I Year Bit Serial #			SGL FAM R 100 wa		ůů		MONTG COUNT 100 TO	S C	AND SECTION (First 7 lines only)	Fact No of Units PriceUnits		15 43				JF 80	.00000 Tol	is Information is b ed with pdfF
066 CMap	PROPERTY LOCATION	CIANICOCIUM	Owner 1: RICHAR Owner 1: RICHAR	Owner 3: Street 1-1009 MANI EV I N	Street 2	SUProv TN Postat 37027	Owner 1: - Owner 2: -	Street 1: Twn/City.	St/Prov: Postal:	NARRATIVE DESCRIPTION		MOBILE HOME	Make Model		PERTY	Z R-1 SG		Canctro	flood Haz:	000	ω +	LAND SECTIO	Use Description Code	AGRI AGRICULTUI		AGRI AGRICULI TUI	AGRI AGRICULTUF	AGRI AGRICULTUI	AGRI AGRICULTUF	Total AC/HA; 80.00000	Disclaimer: Th PDF creat

RESOLUTION TO CHARGE OFF DEBTS IN THE MONTGOMERY COUNTY CLERK'S OFFICE

WHEREAS, the Montgomery County Clerk's Office has attempted to collect certain debts occurred during 2011-2013 calendar years, being nine (9) checks totaling Seven Hundred, Eighty-Three and 25/100 Dollars (\$783.25), as in the attachment; and

WHEREAS, the Montgomery County Clerk's Office, through great effort, has attempted to collect these debts, including, but not limited to, contacting the check writer by phone, mailing certified letters of notification and issuing warrants for those qualifying items, but all such efforts have been unsuccessful; and

WHEREAS, the Montgomery County Clerk has deemed that these debts are bad debts and are uncollectible; and

WHEREAS, it is the desire of the Montgomery County Board of Commissioners to charge off these debts.

NOW, THEREFORE, BE IT RESOLVED by the Montgomery County Board of Commissioners meeting in regular business session on this 13th day of January, 2015, that authorization to charge off the attached list of nine (9) returned checks totaling Seven Hundred, Eighty-Three and 25/100 Dollars (\$783.25) as uncollectible is hereby approved.

Duly passed and approved this 13th day of January, 2015.

	Sponsor		
	Commissioner		
	Approved		
		County Mayor	
Attested			

LAST NAME	FIRST NAME	CHECK AMOUNT	CHECK NUMBER	DATE OF CHECK
GARNER	HEATHER	\$6.00	2031	03/21/11
CLARY	BOBBY G.	\$109.00	1012	04/26/11
HAMMER	MISTY D.	\$155.00	1001	05/20/11
SAWADOGO	YAHAYA	\$11.00	1012	11/21/11
GODSIL JR	STEPHEN L.	\$81.00	1148	05/11/12
LISENBEE	HATTIE	\$366.25	2129	10/11/12
FYKE	GEORGE R.	\$16.00	7852	02/04/13
VOLLMAR	AMY	\$15.00	13904	08/05/13
GRAY	JAIMIE L.	\$24.00	1186	12/16/13
TOTAL		\$ 783.25		

RESOLUTION TO TRANSFER DATA COLLECTION FEE RESERVE FUND MONIES FOR THE PURCHASE OF DATA PROCESSING EQUIPMENT FOR THE SHERIFF'S OFFICE

WHEREAS, a data collection fee is collected for the purchase and maintenance of data processing equipment and services; and

WHEREAS, the data collection fees are accumulated in reserve funds at the end of every fiscal year; and

WHEREAS, the balance of reserve funds set aside for the use of the Sheriff for data processing equipment maintenance and services is estimated to be \$68,097.00 at fiscal year end 2014: and

WHEREAS, the Sheriff's Office requests \$37,650.00 of the data processing fee reserve funds be transferred for the purchase of data processing equipment.

NOW, THEREFORE, BE IT RESOLVED by the Montgomery County Board of Commissioners assembled in Regular Session on this 13th day of January, 2015, that \$37,650.00 be transferred from the Sheriff's Office Data Collection Fee Reserve Funds and placed in the operating budget of the Sheriff's Office for the purpose of purchasing data processing equipment.

SECTION 1. Montgomery County Commission hereby approves the following account classification for the purpose herein stated and as detailed below:

DATA PROCESSING EQUIPMENT 101-56700-00000-56-57090 \$37,650.00

Duly passed and approved this 13th day of January, 2015.

Sponsor _____

Commissioner _____

Approved _____

County Mayor

Attested _____

RESOLUTION AUTHORIZING THE ACCEPTANCE OF GRANT FUNDS FROM THE TENNESSEE DEPARTMENT OF MENTAL HEALTH AND SUBSTANCE ABUSE SERVICES

WHEREAS, the Tennessee Department of Mental Health and Substance Abuse Services has awarded a grant to the Montgomery County Veterans Treatment Court to expand and enhance the program; and

WHEREAS, the total grant contract award amounts to \$124,000.00 for the grant period of October 1, 2014 through September 30, 2015. Per the agreement it is 100% grant funded, requiring no local match dollars during the allocation period and has no requirements for continuation funding upon expiration of the grant.

NOW, THEREFORE, BE IT RESOLVED by the Montgomery County Board of Commissioners assembled in Regular Session on this 13th day January, 2015, that Montgomery County accept the grant in the amount of \$124,000.00 to fund the Montgomery County Veterans Treatment Court.

SECTION 1. Montgomery County hereby accepts \$124,000.00 from the Tennessee Department of Mental Health and Substance Abuse Services for the purpose herein stated and as detailed below:

Revenue	101-53500-00000-53-47590-G1502	124,000.00
Probation Officer	101-53500-00000-53-51110-G1502	39,714.00
Social Security	101-53500-00000-53-52010-G1502	2,462.00
State Retirement	101-53500-00000-53-52040-G1502	5,488.00
Life Insurance	101-53500-00000-53-52060-G1502	53.00
Medical Insurance	101-53500-00000-53-52070-G1502	12,844.00
Medicare	101-53500-00000-53-52120-G1502	600.00
Communication	101-53500-00000-53-53070-G1502	1,000.00
Contributions	101-53500-00000-53-53160-G1502	22,539.00
Printing, Stationary, & Forms	101-53500-00000-53-53490-G1502	300.00
Travel	101-53500-00000-53-53550-G1502	18,000.00
Other Contracted Services	101-53500-00000-53-53990-G1502	1,000.00
Drug & Medical Supplies	101-53500-00000-53-54130-G1502	5,000.00
Office Supplies	101-53500-00000-53-54350-G1502	3,000.00
Furniture & Fixtures	101-53500-00000-53-57110-G1502	7,000.00
Other Capital Outlay	101-53500-00000-53-57990-G1502	5,000.00

Duly passed and approved this 13th day of January, 2015.

Commissioner _____

Approved _____

County Mayor

Attested ____

RESOLUTION TO DISPOSE OF PROPERTY OWNED BY THE CLARKSVILLE-MONTGOMERY COUNTY SCHOOL SYSTEM, LOCATED AT 633 PROVIDENCE BOULEVARD, CLARKSVILLE, TN

WHEREAS, according to the 1964 Unification Plan, Section 21. Acquisition and Sale of *Property*, attached hereto as Exhibit "A," states that if the School Board deems property owned by the Clarksville-Montgomery County School System to be no longer suited or needed for school purposes, the property can be disposed of according to the policy; and

WHEREAS, the Clarksville-Montgomery County School Board owns certain property located at 633 Providence Boulevard, Clarksville, Tennessee, and may determine that said property is no longer suited or needed for school purposes, and may declare it to be surplus property and therefore would need to be disposed of according to the CMCSS's policy; and

WHEREAS, the 1964 Unification Plan, Section 21, requires the approval of the Montgomery County legislative body to sell such property upon that determination.

NOW, THEREFORE, BE IT RESOLVED by the Montgomery County Board of Commissioners assembled in Regular Session on this 13th day of January, 2015, that property located at 633 Providence Boulevard, Clarksville, Tennessee, if deemed to be no longer suited or needed for school purposes and therefore is declared surplus property according to the CMCSS's policy, it is agreed that the property will be disposed of according to the CMCSS Unification Plan.

Duly passed and approved this 13 th day of Jan	nuary, 2015.
Sponsor _	Bring
Commissioner	γ
Approved _	County Mayor

Attested

RESOLUTION AMENDING THE BYLAWS OF THE CLARKSVILLE MONTGOMERY COUNTY SPORTS AUTHORITY

WHEREAS, on October 9, 2006, the Montgomery County Board of Commissioners approved Resolution 06-10-2, *Resolution of the Montgomery County Board of Commissioners Authorizing the Creation of the Clarksville-Montgomery County Sports Authority and Approving the Form of the Charter of said Sports Authority;* and

WHEREAS, Bylaws were created, setting out the structure and function of the Sports Authority. Article XI of the Bylaws states that amendments can be made if approved by a majority of the Board of Directors and shall become effective upon the approval of both the Clarksville City Council and the Montgomery County Board of Commissioners; and

WHEREAS, the Board of Directors of the Clarksville-Montgomery County Sports Authority met on November 10, 2014, and voted to amend the Bylaws. Attached is a copy of the Bylaws with the noted amendments.

NOW, THEREFORE, BE IT RESOLVED by the Montgomery County Board of Commissioners assembled in Regular Session on this the 13th day of January, 2015, that the revisions to the Clarksville-Montgomery County Sports Authority Bylaws is hereby approved.

Duly passed and approved this the 13th day of January, 2015.

Sponsor Commissioner

_ommissioner >

Approved

County Mayor

Attested ____

BYLAWS OF

CLARKSVILLE-MONTGOMERY COUNTY SPORTS AUTHORITY

ARTICLE I - PURPOSE

1.1 The Clarksville-Montgomery County Sports Authority ("Authority") is a duly organized and incorporated entity created, pursuant to the provisions of the Sports Authority Act of 1993, as amended, being Chapter 67 of Title 7 of the Tennessee Code Annotated, and found in Tennessee Code Annotated 7-67-101, etc. seq. The purposes for the Authority is to promote and further develop sports and recreational opportunities in Montgomery County by facilitating and equipping the acquisition, construction, and rehabilitation of sports complexes and other recreational facilities, all as set out in such a statute, and with all of the powers set out in the Charter of the Corporation.

ARTICLE II – OFFICE

2.1 The principal office of the Authority shall be Economic Development Council,312 Madison Street, Clarksville, Tennessee 37040.

2.2 The Board of Directors ("the Board") may also have an office or offices at such other place or places as the Board of Directors may, from time to time, determine and designate.

ARTICLE III – BOARD OF DIRECTORS

3.1 All of the powers of the Authority shall be vested in its Board of Directors, which Board shall be responsible for exercising the powers of the Corporation as set forth in Chapter 67 of Title 7 of the Tennessee Code Annotated, and found in Tennessee Code Annotated 7-67-101, etc. seq., as from time to time amended. The Board shall control all property belonging to Authority, be responsible for its budget, finances, and operation, and otherwise direct its affairs consistent with the powers set out in the Charter of Corporation.

3.2 The Board shall be comprised of eleven (11) voting members, all of whom shall be duly qualified voters of the City of Clarksville and County of Montgomery, Tennessee.

No director shall be an elected official or employee of the City of Clarksville or Montgomery County. The directors shall serve as such without compensation, except that they may be reimbursed for their actual expenses in and about the performance of their duties. Five (5) directors shall be appointed by the Mayor of Montgomery County, subject to the approval of the Board of Commissioners, and they shall be appointed and shall hold office for staggered terms. Five (5) directors shall be appointed by the Mayor of the City of Clarksville, subject to the approval of **Comment [TH1]:** 25 Jefferson Street, Suite 300

Comment [TH2]: Nine (9)

Comment [TH3]: be the same board of director that comprise the Clarksville Montgomery County Tourist Commission.

the Clarksville City Council, and they shall be so appointed that they shall hold office for staggered terms. Furthermore, one (1) director shall be jointly appointed by both Mayors, subject to the approval of the Montgomery County Board of Commissioners and the Clarksville City Council, and such may serve as Chairman of the Board of Directors of the Corporation. The current directors elected and their terms of office are as follows:

Board Members	Appointed By	Terms
Carolyn Pierce	County	4
Milan Lewis	County	6
Steve Stroman	County	2
Don Jenkins	County	4
Billy Atkins	County	6
Connie Silk	City	4
Jeannie Beauchamp	City	6
Leo Millan	City	2
Larry Rocconi	City	4
Randy Clouser	City	2
Doug Weiland	Both City and County	6

Upon the expiration of the terms of the directors named above, the terms of all directors shall be six (6) years; provided, that if at the expiration of any term of office of any director, a successor thereto shall not have been elected, then such director shall hold over until a successor has been duly elected and qualified. No director shall serve more than two (2) successive six (6) year terms.

3.3 Vacancies in the Board of Directors by reason of death, resignation, expiration of term, or other cause shall be filled by the applicable appointing body for that director, and such newly appointed director filling an unexpired term shall hold office for the balance of that term.

ARTICLE IV – MEETINGS OF THE BOARD OF DIRECTORS

4.1 The Board of Directors' meetings shall be held at the principal office of the Corporation, or at such other place as may, from time to time, be designated by the Chairman of the Board of Directors.

4.2 Regular meetings shall be held at such times and frequency as may be determined by the Board of Directors and special meetings may be called by the Chairman or any two (2) directors, by giving five (5) days' notice to each director. Notice shall be deemed given when delivered in person or posted in the United States Mail, postage prepaid, addressed to each director at such director's address of record maintained by the Secretary of the Corporation.

Comment [TH4]: Remove

Comment [TH5]: Remove

4.3 The annual meetings of the Board of Directors of the Corporation shall be held at the principal office of the Corporation, or at such other place as may, from time to time, be designated by the Chairman of the Board of Directors. Such annual meetings shall be held on the last Monday in January, beginning with the year 2008. A notice setting out the time and place of such annual meeting shall be mailed, postage prepaid, to each member of the Board of Directors, at least fifteen (15) days prior to the annual meeting.

4.4 A majority of the entire membership of the Board of Directors shall constitute a quorum of the transaction of any business. Unless a greater number of percentage is required by these Bylaws, or otherwise, the vote of a majority of the total number of directors comprising the Board shall be required for the action of the Board of Directors.

4.5 All meetings shall be deemed open meetings in compliance with the open meetings laws of the State of Tennessee and public notice of all meetings, whether annual, regular, or special, of the Board of Directors, shall be given in accordance with applicable law.

ARTICLE V – OFFICERS

5.1 The officers of the Corporation shall consist of a Chairman, a Vice Chairman, a Secretary, a Treasurer, and such other officers as the Board shall, from time to time, deem necessary or desirable. The offices of Secretary and Treasurer may be held by the same person.

5.2 The initial officers of the Corporation shall be elected by the Board of Directors at its first meeting or as soon thereafter as may be convenient. Each initial officer shall hold office until the annual meeting of the Board of Directors in the year 2008 and, thereafter, until his or her successor has been duly elected and qualified. Subsequent officers of the Corporation shall be elected at the annual meeting of the Board of Directors. Each such officer shall be elected for a one-year term, but shall continue to hold office until his or her successor has been duly elected and qualified.

5.3. The Chairman shall preside at all meetings of the directors and discharge all of the duties which devolve upon a presiding officer, and perform such other duties as may be prescribed by the Board of Directors.

5.4 The Vice Chairman shall perform such duties as may be assigned to him/her. In the case of death, disability, or absence of the Chairman, the Vice Chairman shall perform and be vested with all of the duties and powers of the Chairman.

5.5 The Secretary shall keep the record of the minutes of the proceedings in each meeting. The Secretary shall have custody of all books, records, and papers of the Corporation, except such as shall be in charge of the Treasurer or such person or

Comment [TH6]: The officers of the Corporation shall consist of the same officer duly elected by the Clarksville Montgomery County Tourist Commission., and their after shall continue to hold office until his or her successor has been duly elected and qualified.

Comment [TH7]: Remove

Comment [TH8]: Additional he or she will keep the record of the minutes of the processing's in each meeting, and shall have custody of all books, records, and papers of the Corporation, except such as shall be in charge of the Treasurer or such person or persons authorized to have custody and possession thereof by a proper resolution of the Board of Directors. persons authorized to have custody and possession thereof by a proper resolution of the Board of Directors.

5.6 The Treasurer shall keep account of all money received and disbursed and shall deposit the same with a bank or trust company which is a member of the Federal Deposit Insurance Corporation.

5.7 Other officers shall perform such duties as shall be designated by the Board of Directors.

5.8 Each of such officers may be removed at any time by the affirmative vote of the majority of the entire Board of Directors.

5.9 If any office becomes vacant for any reason, the Board of Directors may choose a successor who shall hold office for the unexpired term of such office.

ARTICLE VI - WAIVER OF NOTICE

6.1 Whenever any notice whatever is required to be given under the provisions of these Bylaws or under the provisions of Certificate of Incorporation or under the provisions of the law under which this Corporation is organized, waiver thereof in writing, signed by the person or persons entitled to such notice, whether before or after the time stated therein, shall be deemed equivalent to the giving of such notice.

ARTICLE VII - CONFLICTS OR DUALITY OF INTEREST POLICY

7.1 <u>Purpose</u>. The purpose of the conflict of interest policy is to protect this taxexempt organization's ("Organization") interest when it is contemplating entering into a transaction or arrangement that might benefit the private interest of an officer or director of the Organization or might result in a possible excess benefit transaction. This policy is intended to supplement but not replace any applicable state and federal laws governing conflict of interest applicable to nonprofit and charitable organizations.

- 7.2 Definitions.
- a. <u>Interested Person</u>. Any director, principal officer, or member of a committee with governing board delegated powers, who has a direct or indirect financial interest, as defined below, is an interested person.
- b. <u>Financial Interest.</u> A person has a financial interest if the person has, directly or indirectly, through business, investment, or family:
 (i) An ownership or investment interest in any entity with which the Organization has a transaction or arrangement.
- (ii) A compensation arrangement with the Organization or with any entity or individual with which the Organization has a transaction or arrangement, or

Comment [TH9]: Remove



Comment [TH11]: Remove

(iii) A potential ownership or investment interest in, or compensation arrangement with, any entity or individual with which the Organization is negotiating a transaction or arrangement.

Compensation includes direct or indirect remuneration as well as gifts or favors that are not insubstantial.

A financial interest is not necessarily a conflict of interest. Under Section 8.3, a person who has a financial interest may have a conflict of interest only if the appropriate governing board or committee decides that a conflict of interest exists.

- 7.3 <u>Procedures.</u>
- a. <u>Duty to Disclose.</u> In connection with any actual or possible conflict of interest, an interested person must disclose the existence of the financial interest and be given the opportunity to disclose all material facts to the directors and members of committees with governing board delegated powers considering the proposed transaction or arrangement.
- b. <u>Determining Whether a Conflict of Interest Exists.</u> After disclosure of the financial interest and all material facts, and after any discussion with the interested person, he/she shall leave the governing board or committee meeting while the determination of the conflict of interest is discussed and voted upon. The remaining board or committee members shall decide if a conflict of interest exists.
- c. <u>Procedures for Addressing the Conflict of Interest.</u>
 - (i) An interested person may make a presentation at the governing board or committee meeting, but after the presentation, he/she shall leave the meeting during the discussion of, and the vote on, the transaction or arrangement involving the possible conflict of interest.
 - (ii) The chairperson of the governing board or committee shall, if appropriate, appoint a disinterested person or committee to investigate alternatives to the proposed transaction or arrangement.
 - (iii) After exercising due diligence, the governing board or committee shall determine whether the Organization can obtain with reasonable efforts a more advantageous transaction or arrangement from a person or entity that would not give rise to a conflict of interest.
 - (iv) If a more advantageous transaction or arrangement is not reasonably possible under circumstances not producing a conflict of interest, the governing board of committee shall determine by a majority vote of the disinterested directors whether the transaction or arrangement is in the Organization's best interest, for its own benefit, and whether it is fair and reasonable. In conformity with the above determination it shall make its decision as to whether to enter into the transaction or arrangement.
- d. <u>Violations of the Conflict of Interest Policy.</u>
 - (i) If the governing board or committee has reasonable cause to believe a member has failed to disclose actual or possible conflicts of interest, it

shall inform the member of the basis for such belief and afford the member an opportunity to explain the alleged failure to disclose.

- (ii) If, after hearing the member's response and after making further investigation as warranted by the circumstances, the governing board or committee determines the member has failed to disclose an actual or possible conflict of interest, it shall take appropriate disciplinary and corrective action.
- 7.4 <u>Records of Proceedings.</u> The minutes of the governing board and all committees with board delegated powers shall contain:
- The names of the persons who disclosed or otherwise were found to have a financial interest in connection with an actual or possible conflict of interest, the nature of the financial interest, any action taken to determine whether a conflict of interest was present, and the governing board's or committee's decision as to whether a conflict of interest in fact existed.
- b. The names of the persons who were present for discussions and votes relating to the transaction or arrangement, the content of the discussion, including any alternatives to the proposed transaction or arrangement, and a record of any votes taken in connection with the proceedings.
- 7.5 <u>Compensation.</u>

a. A voting member of the governing board who receives compensation, directly or indirectly, from the Organization for services is precluded from voting on matters pertaining to that member's compensation.

b. A voting member of any committee whose jurisdiction includes compensation matters and who receives compensation, directly or indirectly, from the Organization for services is precluded from voting on matters pertaining to that member's compensation.

c. A voting member of the governing board or any committee whose jurisdiction includes compensation matters and who receives compensation, directly or indirectly, from the Organization, either individually or collectively, is prohibited from providing information to any committee regarding compensation.

7.6 <u>Annual Statements.</u> Each director, principal officer and member of a committee with governing board delegated powers shall annually sign a statement which affirms such person.

a. Has received a copy of the conflicts of interest policy.

b. Has read and understands the policy.

c. Has read and understands the policy.

d. Understands the Organization is tax-exempt and in order to maintain its federal tax exemption, it must engage primarily in activities, which accomplish one or more of its tax-exempt purposes.

a.

- 7.7 <u>Periodic Reviews.</u> To ensure the Organization operates in a manner consistent with tax-exempt purposes and does not engage in activities that could jeopardize its tax-exempt status, periodic reviews shall be conducted. The periodic reviews shall, at a minimum, include the following subjects:
 - a. Whether compensation arrangements and benefits are reasonable, based on competent survey information, and the result of arm's length bargaining.
 - b. Whether partnerships, joint ventures, and arrangements with management organizations conform to the Organization's written policies, are properly recorded, reflect reasonable investment or payments for goods and services, further charitable purposes and do not result in inurement, impermissible private benefit or in an excess benefit transaction.
- 7.8 <u>Use of Outside Experts.</u> When conducting the periodic reviews as provided in Section 8.7, the Organization may, but need not, use outside advisors. If outside experts are used, their use shall not relieve the governing board of its responsibility for ensuring periodic reviews are conducted.

ARTICLE VIII - INDEMNIFICATION

- 8.1 The Authority shall indemnify any individual member of the Board of Directors against any liability incurred by such director, if the same was incurred in a proceeding whereby such director conducted himself/herself in good faith and reasonably believed such conduct was in the best interest of the Authority, and shall further indemnify in all other cases where such conduct was, at least not opposed to the best interest of the Board.
- 8.2 The Authority shall indemnify any member of the Board of Directors who is wholly successful, on the merits or otherwise, or who is immune from suit under the provisions of Tennessee Code Annotated 48-58-601, in the defense of any proceeding to which such board member was a party because of being a director, against all reasonable expenses incurred by such board member in connection with the proceeding.
- 8.3 The Authority shall indemnify its officers, employees, and agents who are not a Director of the Board to the same extent as such indemnity is afforded to a Director in Paragraphs 8.1 and 8.2 above herein.

<u>ARTICLE IX – SEAL</u>

9.1 The Corporation may have a seal in such form as may be determined by the Board of Directors. The words "The Clarksville-Montgomery County Sports Authority" shall appear thereon. The absence of a seal being impressed on an official document of the Corporation shall not affect the validity or enforceability of such document where otherwise properly authorized and executed.

ARTICLE X – ROBERT'S RULES OF ORDER

10.1 Subject to the requirements of these Bylaws, the proceedings at all Board and Committee meetings shall be governed by the then current edition of Robert's Rules of Order.

ARTICLE XI – AMENDMENTS

11.1 These Bylaws may be amended by a majority vote of the Board of Directors at any annual meeting or any special meeting called for that purpose, provided that copies of said proposed amendment have been furnished to all members not less than five (5) days prior to such meeting, and shall become effective upon the approval of both the Clarksville City Council and the Board of Commissioners of Montgomery County.

Amended Bylaws: Approved by the Board of Directors on the _____ day of _____ 2006. Comment [TH12]: 2014

Chairman

Secretary

Comment [TH13]: Vice Chairman

RESOLUTION TO CONVEY A SANITARY SEWER EASEMENT AND REVISE AN EXISTING SANITARY SEWER EASEMENT, PREVIOUSLY CONVEYED, IN ROTARY PARK TO THE CITY OF CLARKSVILLE

WHEREAS, the Montgomery County Board of Commissioners approved Resolution 12-6-3 conveying a sanitary sewer easement across certain real estate owned by Montgomery County, Tennessee, located at Rotary Park, Clarksville, Tennessee, to the City of Clarksville, Tennessee, for the purpose of extending a City sanitary sewer line; and

WHEREAS, a copy of said Resolution is attached hereto as Exhibit "A"; and

WHEREAS, the actual route of the sanitary sewer line was revised during planning and construction, in order to reduce disturbance to Rotary Park and reduce construction expenses for the City of Clarksville, Tennessee; and

WHEREAS, a revised sanitary sewer easement is required to replace the aforementioned existing sanitary sewer easement approved in Resolution 12-6-3, in order to capture the actual location of the City sanitary sewer line; and

WHEREAS, a copy of said easement is attached hereto as Exhibit "B"; and

WHEREAS, the City of Clarksville, Tennessee, is also in need of an easement across certain real estate more recently acquired by Montgomery County, Tennessee, by deed of record in Official Record Book Volume 1462, Pages 2524-2526 of the Register's Office of Montgomery County, Tennessee, and identified as Map 081, Tax Parcel #101.00 in the Montgomery County Tax Assessor's Office; and

WHEREAS, said real estate is now considered to be a portion of Rotary Park, Clarksville, Tennessee; and

WHEREAS, a copy of said easement is attached hereto as Exhibit "C"; and

WHEREAS, the presence of these sanitary sewer easements and lines will save Montgomery County a substantial amount of money on sewer services to future improvements upon the property; and

WHEREAS, the Montgomery County Board of Commissioners feel it is in the best interest of the citizens of Clarksville-Montgomery County that said sanitary sewer easements be granted to the City of Clarksville.

NOW, THEREFORE, BE IT RESOLVED by the Montgomery County Board of Commissioners assembled in regular session on this 13th day of January, 2015, that the County Mayor is hereby authorized to sign all necessary documents to convey the sanitary sewer easements, as described in Exhibits "B" and "C" attached hereto, to the City of Clarksville.

Duly passed and approved this 13th day of January, 2015.

Sponsor Ma	Lilling
Commissioner	ant
Approved	

County Mayor

Attested

EXHIBIT A

RESOLUTION TO CONVEY A SANITARY SEWER EASEMENT IN ROTARY PARK TO THE CITY OF CLARKSVILLE

WHEREAS, the City of Clarksville is in need of an easement across certain real estate owned by Montgomery County, Tennessee, located at Rotary Park, Clarksville, Tennessee: and

WHEREAS, said easement shall be utilized for the purposes of extending a City sanitary sewer line; and

WHEREAS, a copy of said Easement is attached hereto as Exhibit "A;" and

WHEREAS, the presence of the Sanitary Sewer easement will save Montgomery County a substantial amount of money on sewer services to future improvements upon the property; and

WHEREAS, the Montgomery County Board of Commissioners feel it is in the best interest of the citizens of Clarksville-Montgomery County that said sanitary sewer easement be granted to the City of Clarksville.

NOW, THEREFORE, BE IT RESOLVED by the Montgomery County Board of Commissioners assembled in regular session on this 11th day of June, 2012. that the County Mayor is hereby authorized to sign all necessary documents to convey the sanitary sewer easement. as described in Exhibit "A" attached hereto, to the City of Clarksville.

Duly approved this 11th day of June, 2012.

Sponsor Commissioner pproved

Attested N

Montgomery County Property I Rotary Park Road Deed Book V222, Page 1, R.O.M.C.T. Tax Map 081, Parcel 100.00

AGREEMENT OF DEDICATION OF EASEMENT

For and in consideration of the mutual benefits that will accrue by reason of the herein after described improvements Montgomery County, a political subdivision of the State of Tennessee, does hereby grant, bargain, sell, transfer and convey unto the City of Clarksville, a Tennessee Municipal Corporation, its successors and assigns forever, permanent easements and/or right-of-way for the purpose of sanitary sewer, water and/or natural gas utilities.

Permanent Utility Easement #1

Said easement being 15 feet wide and having a centerline described as follows:

Commencing at a point in a western boundary of the Montgomery County property as described in Deed Book V222, Page I, said point being on a shared property line between the Montgomery County property and the Martha M. Pile property as described in Deed Book V408, Page 1818, said point being South 07°19'07" West, 217.86 feet from an existing iron pin that serves as the northeast corner of the Martha M. Pile property.

Said centerline thence runs South 86°05'36" East, 21.46 feet to a point; thence South 43°48'44" East, 29.63 feet to the point of termination of Permanent Utility Easement #1 in the approximate centerline of Wall Branch, said termination point being a point on a shared property line between the Montgomery County property and the Herschel T. Harris property as described in Deed Book V1218, Page 1128.

Said Permanent Utility Easement #1 measuring approximately 766 square feet, or 0.0176 acres.

Permanent Utility Easement #2

Said easement being 15 feet wide and having a centerline described as follows:

Commencing at a point in a northern boundary of the Montgomery County property as described in Deed Book V222, Page 1, said point being on a shared property line between the Montgomery County property and the Evangeline Stanley property as described in Deed Book V92, Page 430, said point being North 80°56'54" West, 243.0 feet from an existing iron pin that serves as a southeast corner of the Evangeline Stanley property, the southwest corner of the Trent C. Knott property as described in Deed Book V1185, Page 114, on a shared property line with the Montgomery County property.

Said centerline thence runs South 06°52'50" West, 244.0 feet to a point; thence South 63°23'36" West, 120.0 feet to a point; thence South 86°50'30" West, 263.2 feet to a point; thence North 70°15'53" West, 219.3 feet to a point; thence North 37°12'38" West, 60.2 feet to a point; thence South 74°59'20" West, 119.9 feet to a point; thence North 81°57'49" West, 164.5 feet to the point of termination of Permanent Utility Easement #2, said termination point being a point on a shared property line between the Montgomery County property and the Herschel T. Harris property as described in Deed Book V1218, Page 1128.

Said Permanent Utility Easement #2 measuring approximately 17,867 square feet, or 0.410 acres.

Permanent Utility Easement #3

Said easement being 15 feet wide and having a centerline described as follows:

Commencing at a point in an eastern boundary of the Montgomery County property as described in Deed Book V222, Page 1, said point being on a shared property line between the Montgomery County property and the Parkvue Village, LLC property as described in Deed Book V1055, Page 929, said point being South 06°04'14" West, 70.6 feet from an existing iron pin that serves as a northeast corner of the This instrument was prepared by Clarksville Gas and Water Department Clarksville, TN 37043

Montgomery County property, a northwest corner of the Parkvue Village, LLC property, and a southern corner of the James P. Snider property as described in Deed Book V1236, Page 955.

Said centerline thence runs North 62°15'32" West, 43.5 feet to a point; thence North 68°50'35" West, 178.1 feet to a point; thence North 89°44'37" West, 232.8 feet to a point; thence North 77°32'03" West, 320.9 feet to a point; thence North 56°11'45" West, 205.0 feet to the point of termination of Permanent Utility Easement #3, said termination point being a point on the centerline of Permanent Easement #2.

Said Permanent Utility Easement #3 measuring approximately 14,705 square feet, or 0.338 acres.

Temporary Access Easement and Material and Equipment Storage Easement

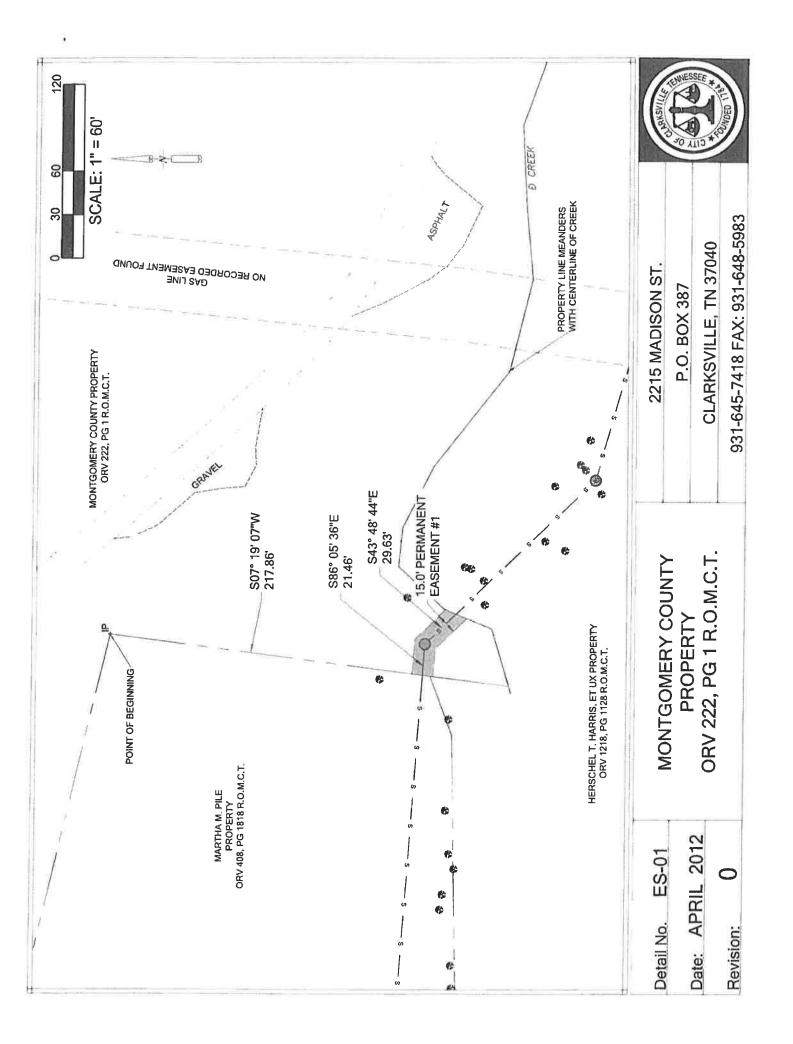
Said Temporary Access Easement includes use of Rotary Park Road, as well as off-road access from Rotary Park Road to the southwest towards Permanent Utility Easement #1, off-road access from Rotary Park Road to the south along the existing BP Petroleum Pipeline Easement, and from Rotary Park Road to the southeast along the existing TVA easement.

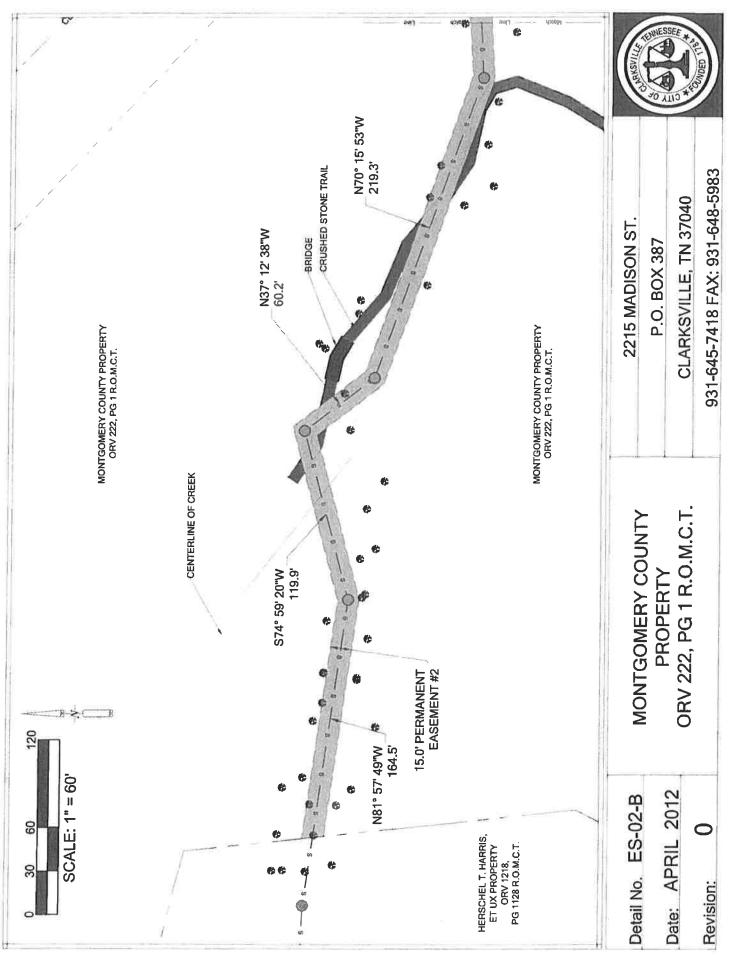
Said Temporary Material and Equipment Storage Easement includes grassed areas adjacent to Permanent Utility Easement #1, grassed areas adjacent to the existing BP Petroleum Pipeline Easement both north and south of Rotary Park Road, and the grassed area generally bound to the west by Rotary Park Road, the northeast by the TVA easement and the south by an existing treeline.

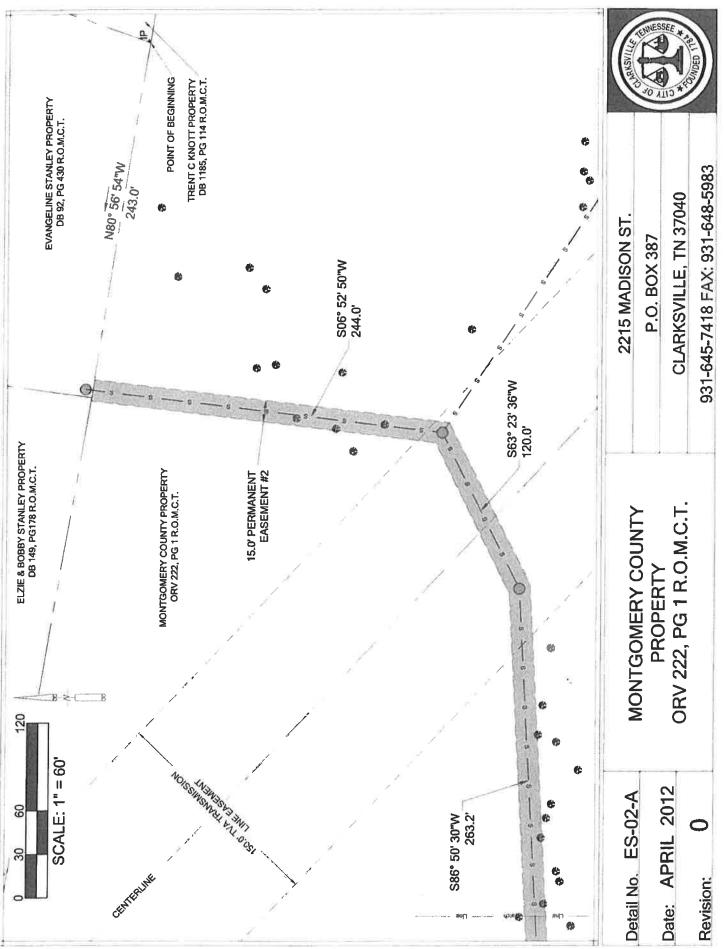
To have and to hold said easement or right-of-way to the City of Clarksville, its successors and assigns forever. I/we do further covenant with said City of Clarksville, that I am/we are lawfully seized and possessed of said land in fee simple and have a good right to make this conveyance.

Grantor does further covenant with said City of Clarksville, that said portion of parcel of land as aforedescribed is to remain the property of the undersigned and may be used for any lawful purpose or purposes desired after the construction of all of the aforesaid improvements, provided in the opinion of the City of Clarksville, said use or uses do not destroy, weaken or damage the above mentioned improvements or interfere with the operation or maintenance thereof. The City of Clarksville hereby covenants that upon completion of construction it will restore the herein above described property to its original condition, or as near thereto as is reasonably possible.

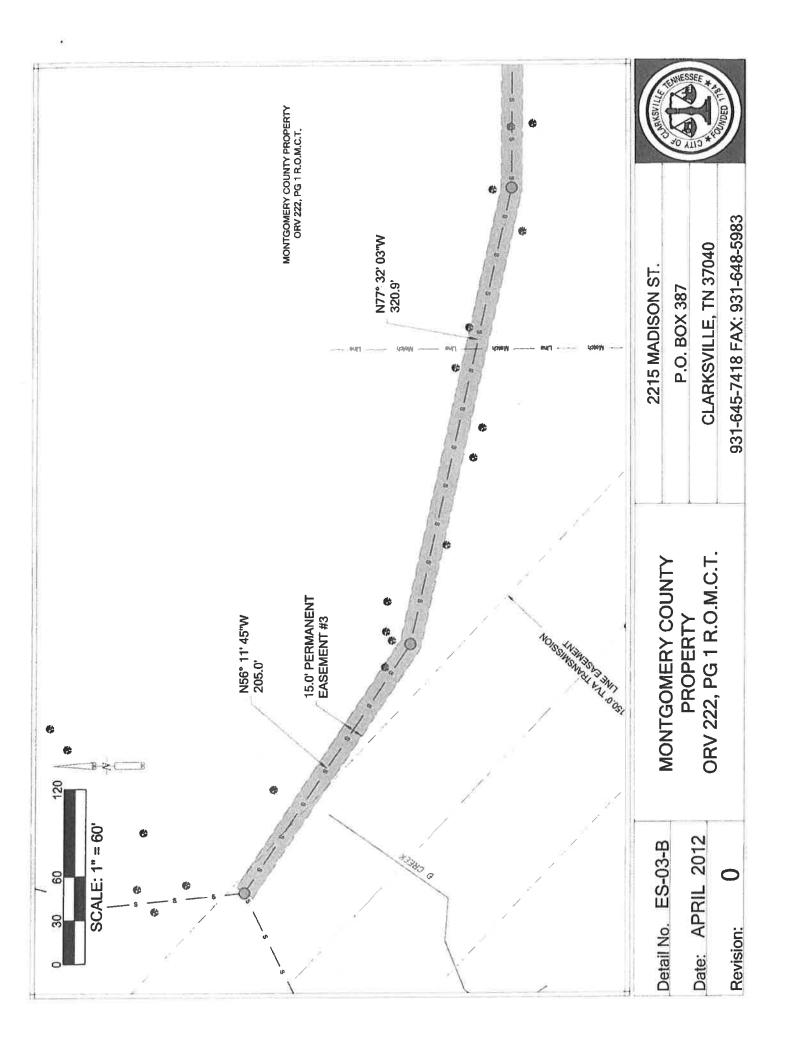
	Signed, this	day of	, 20
			-
STATE OF TENNESSEE MONTGOMERY COUNTY			
Personally appeared before me, the undersigned Sate and County, the within named acquainted, and who acknowledge that therein contained.		, the bargainer, with wh	Public in and for said nom I am personally nent for the purposes
Witness my hand and seal at Clarksville, Tennessee, this	day of		20
My comm	ission expires:		
			Notary Public

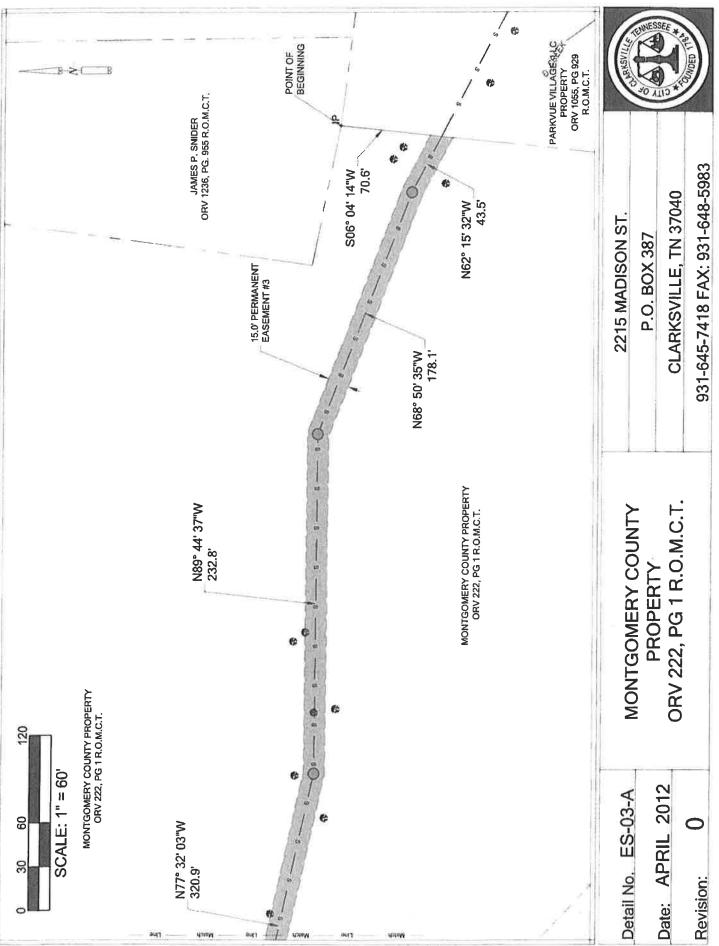






K.





.

EXHIBIT B

This instrument was prepared by Clarksville Gas and Water Department Clarksville, TN 37043 Monigomery County Property I Rotary Park Road Deed Book V222, Page I, R.O.M.C.T. Tax Map 081, Parcel 100,00

AGREEMENT OF DEDICATION OF EASEMENT

For and in consideration of the mutual benefits that will accrue by reason of the herein after described improvements *Uwe* do hereby grant, bargain, sell, transfer and convey unto the City of Clarksville, a Tennessee Municipal Corporation, its successors and assigns forever, permanent easements and/or right-ofway for the purpose of sanitary sewer, water and/or natural gas utilities.

Permanent Utillty Easement #1

Said easement being 15 feet wide and having a centerline described as follows:

Commencing at a point in a western boundary of the Montgomery County property as described in Deed Book V222, Page 1, said point being on a shared property line between the Montgomery County property and the Martha M. Pile property as described in Deed Book V408, Page 1818, said point being South 07°19'07'' West, 217.9 feet from an existing iron pin that serves as the northeast corner of the Martha M. Pile property.

Said centerline thence runs South 86°05'36" East, 21.5 feet to a point; thence South 43°48'44" East, 29.6 feet to the point of termination of Permanent Utility Easement #1 in the approximate centerline of Wall Branch, said termination point being a point on a shared property line between the subject Montgomery County property and the Montgomery County property as described in Deed Book V1462, Page 2524.

Said Permanent Utility Easement #1 measuring approximately 766 square feet, or 0.0176 acres.

Permanent Utility Easement #2

Said easement being 15 feet wide and having a centerline described as follows:

Commencing at a point in a northern boundary of the Montgomery County property as described in Deed Book V222, Page 1, said point being on a shared property line between the Montgomery County property and the Evangeline Stanley property as described in Deed Book V92, Page 430, said point being North 80°56'28" West, 246.2 feet from an existing iron pin that serves as a southeast corner of the Evangeline Stanley property, the southwest corner of the Trent C. Knott property as described in Deed Book V1208, Page 1891, on a shared property line with the Montgomery County property.

Said centerline thence runs South 45°54'06" West, 189.9 feet to a point; thence South 45°54'06" West, 140.1 feet to a point; thence South 62°47'39" West, 178.2 feet to a point; thence North 70°15'53" West, 219.3 feet to a point; thence North 37°12'38" West, 60.2 feet to a point; thence South 74°59'20" West, 119.9 feet to a point; thence North 31°57'49" West, 164.5 feet to the point of termination of Permanent Utility Easement #2, said termination point being a point on a shared property line between the subject Montgomery County property and the Montgomery County property as described in Deed Book V1462, Page 2524.

Said Permanent Utility Easement #2 measuring approximately 16,849 square feet, or 0.387 acres.

Permanent Utility Easement #3

Said easement being 15 feet wide and having a centerline described as follows:

Commencing at a point in an eastern boundary of the Montgomery County property as described in Deed Book V222, Page 1, said point being on a shared property line between the Montgomery County property and the Parkvue Village, LLC property as described in Deed Book V1055, Page 929, said point being South 06"04"14" West, 70.6 feet from an existing iron pin that serves as a northeast corner of the Montgomery County property, a northwest corner of the Parkvue Village, LLC property, and a southern corner of the James P. Snider property as described in Deed Book V1236, Page 955.

Said centerline thence runs North 62°15'32" West, 43.5 feet to a point; thence North 68°50'35" West, 178.1 feet to a point; thence North 89°44'37" West, 232.8 feet to a point; thence North 77°32'03" West, 380.5 feet to a point; thence North 46°28'52" West, 290.3 feet to the point of termination of Permanent Utility Easement #3, said termination point being a point on the edge of Permanent #2.

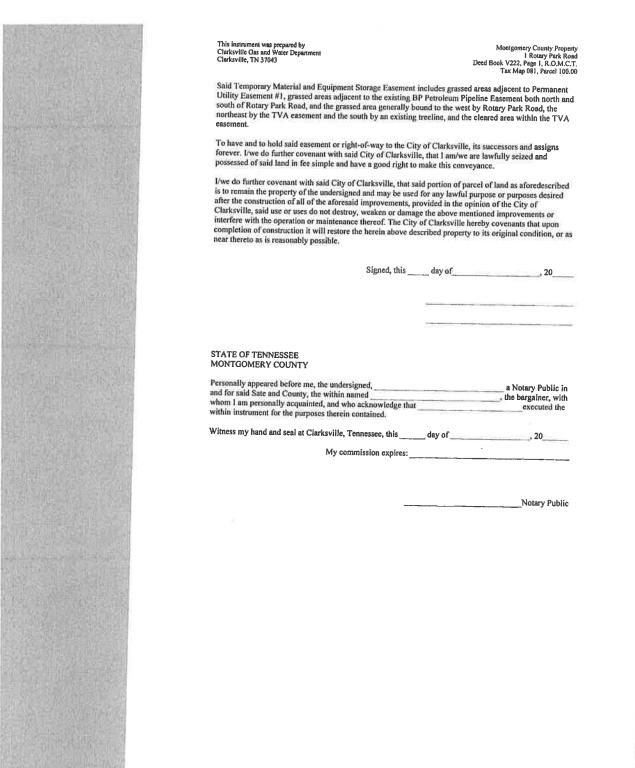
Said Permanent Utility Easement #3 measuring approximately 17,027 square feet, or 0.391 acres.

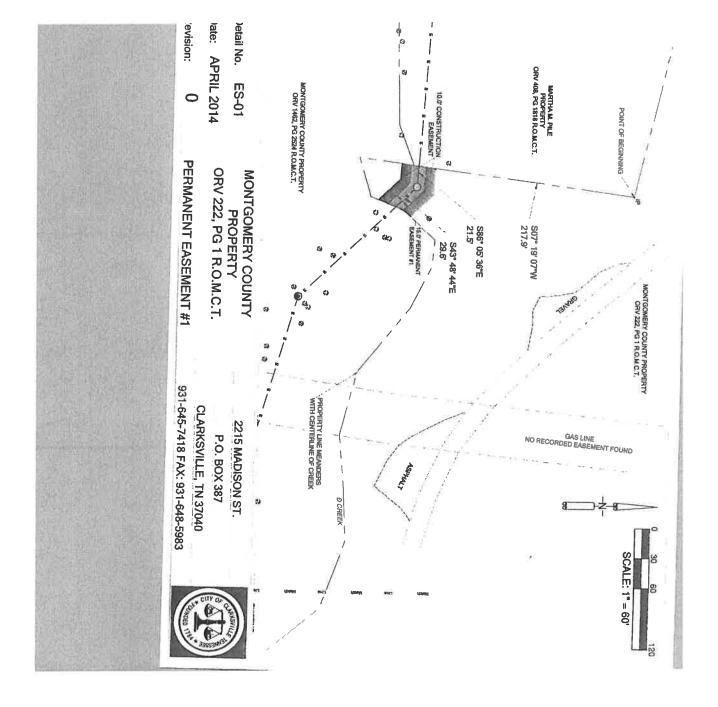
Temporary Construction Easement

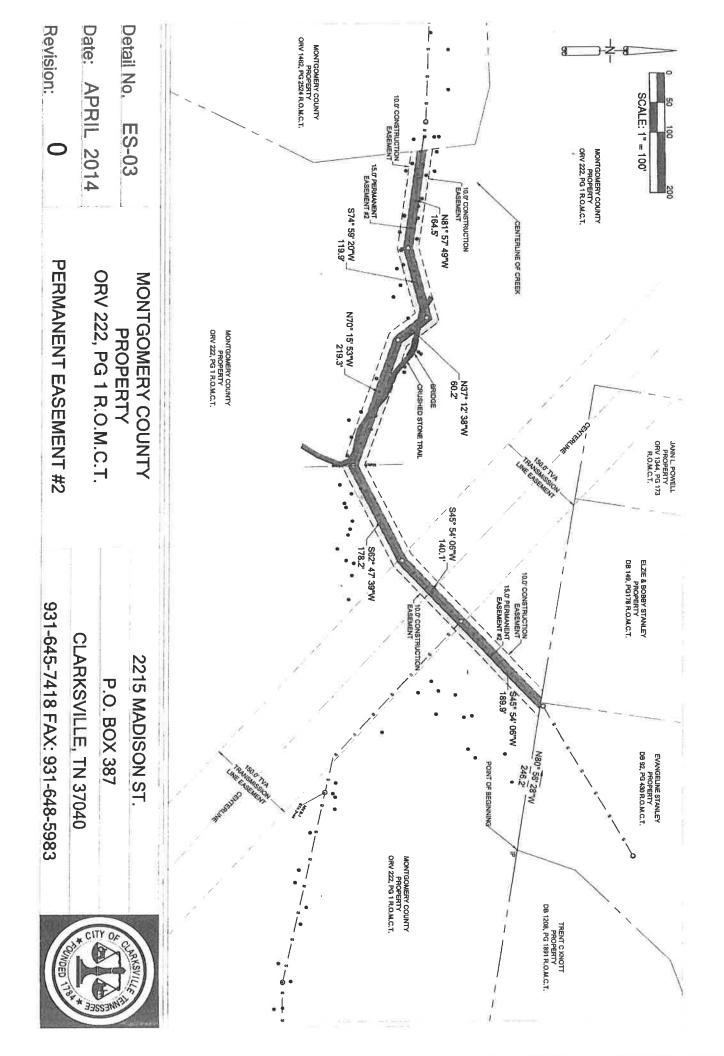
A 10-foot wide temporary construction easement adjacent and parallel to each side of the above-described permanent utility easements is included where applicable.

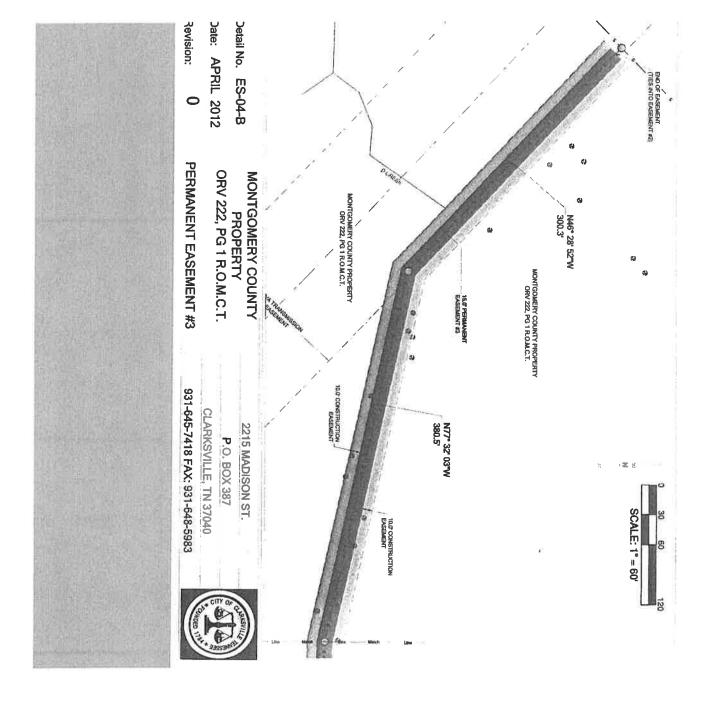
Temporary Access Easement and Material and Equipment Storage Easement

Said Temporary Access Easement includes use of Rotary Park Road, as well as off-road access from Rotary Park Road to the southwest towards Permanent Utility Easement #1, off-road access from Rotary Park Road to the south along the existing BP Petroleum Pipeline Easement, and off-road access from Rotary Park Road to the southeast along the existing TVA easement.












EXHIBIT C

This instrument was prepared by Clarksville Gas and Water Department Clarksville, TN 37043 Montgomery County, Tennessee Property 0 E. Old Ashland City Road Deed Book V1462, Page 2524 Tax Map 081, Parcel 101,00

AGREEMENT OF DEDICATION OF EASEMENT

For and in consideration of the mutual benefits that will accrue by reason of the herein after described improvements l/we do hereby grant, bargain, sell, transfer and convey unto the City of Clarksville, a Tennessee Municipal Corporation, its successors and assigns forever, permanent easements and/or right-ofway for the purpose of sanitary sewer, water and/or natural gas utilities.

Permanent Utility Easement

Said easement being 15 feet wide and having a centerline described as follows:

Commencing at a point in the eastern boundary of the Montgomery County, Tennessee property as described in Deed Book V1462, Page 2524, said point being on a shared property line between the subject Montgomery County, Tennessee property and the Montgomery County, Tennessee property as described in Deed Book V222, Page 1, said point being South 05°58°15° East, 89.36 feet from an existing iron pin located approximately in the centerline of Wall Branch that serves as the northeast corner of the subject Montgomery County, Tennessee property.

Said centerline thence runs North 81°57'49" West, 47.39 feet to a point; thence North 88°01'35" West, 395.96 feet to a point; thence North 74°02'48" West, 396.61 feet to a point; thence North 43°48'44" West, 132.19 feet to the point of termination of the Permanent Utility Easement, said termination point located approximately in the centerline of Wall Branch, said termination point being on a shared property line between the Montgomery County, Tennessee property described in Deed Book V1462, Page 2524 and the Montgomery County, Tennessee property described in Deed Book V222, Page 1.

Said Permanent Utility Easement measuring approximately 14,592 square feet, or 0,335 acres.

Temporary Construction Easement

A 10-foot wide temporary construction easement adjacent and parallel to each side of the described utility easement is included where applicable.

To have and to hold said easement or right-of-way to the City of Clarksville, its successors and assigns forever. I/we do further covenant with said City of Clarksville, that I am/we are lawfully seized and possessed of said land in fee simple and have a good right to make this conveyance.

I/we do further covenant with said City of Clarksville, that said portion of parcel of land as aforedescribed is to remain the property of the undersigned and may be used for any lawful purpose or purposes desired after the construction of all of the aforesaid improvements, provided in the opinion of the City of Clarksville, said use or uses do not destroy, weaken or damage the above mentioned improvements or interfere with the operation or maintenance thereof. The City of Clarksville hereby covenants that upon completion of construction it will restore the herein above described property to its original condition, or as near thereto as is reasonably possible.

Signed, this _____ day of _____, 20____,

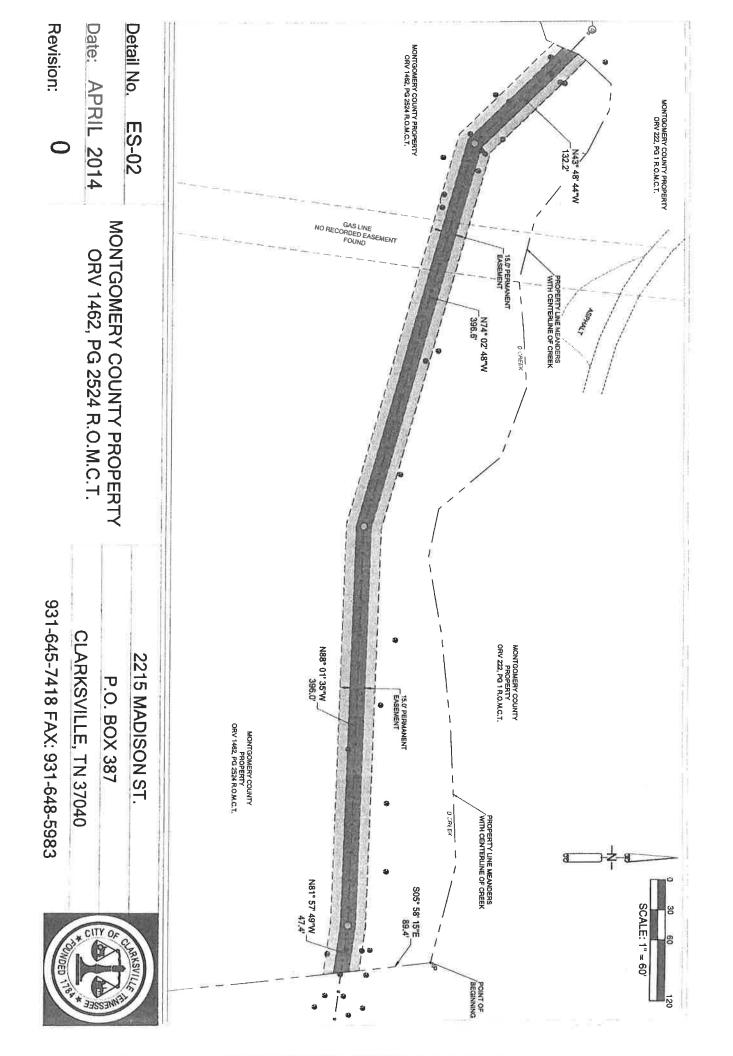
STATE OF TENNESSEE MONTGOMERY COUNTY

Personally appeared before me, the undersigned, a Notary Public in and for said Sate and County, the within named , the bargainer, with whom I am personally acquainted, and who acknowledge that ________executed the within instrument for the purposes therein contained.

Witness my hand and seal at Clarksville, Tennessee, this _____ day of ______, 20_____

My commission expires:

Notary Public



RESOLUTION AUTHORIZING THE ISSUANCE, SALE, AND PAYMENT OF BOND ANTICIPATION NOTES NOT TO EXCEED \$1,708,900

WHEREAS, the Governing Body of Montgomery County, Tennessee (the Local Government) has determined that it is necessary and desirable to provide funds for the following equipment purchase for Bi-County Solid Waste; and

WHEREAS, the Governing Body has determined that the equipment will promote or provide a traditional governmental activity or otherwise fulfill a public purpose; and

WHEREAS, the Local Government intends to issue and sell general obligation bonds (the "Bonds") pursuant to the provisions of Title Nine, Tennessee Code Annotated, to finance the cost of the Project; and

WHEREAS, under the provisions of Parts I, IV, and VI of Title 9, Chapter 21, Tennessee Code Annotated (the "Act"), local governments in Tennessee are authorized to issue and sell interest bearing bond anticipation notes for the purpose of providing funds in anticipation of the issuance of bonds upon the approval of the State Director of Local Finance; and

WHEREAS, the Governing Body finds that it is advantageous to the Local Government to authorize the issuance of bond anticipation notes at this time.

NOW THEREFORE, BE IT RESOLVED, by the Governing Body of Montgomery County Tennessee, as follows:

Section 1. That, for the purpose of providing funds in anticipation of the issuance of the Bonds, the Chief Executive Officer of the Local Government is hereby authorized in accordance with the terms of this resolution, and upon approval of the State Director of Local Finance, to issue an interfund loan not to exceed five hundred thousand dollars (\$1708, 900).

Section 2. That the interfund loan shall mature not later than two (2) years after the date of issuance. If any of the interfund loan shall remain unpaid at the end of two (2) years from the original issue date, then the unpaid Notes shall be renewed or extended as permitted by law, or retired from the funds of the Local Government or be converted into bonds pursuant to state law, or be otherwise liquidated as approved by the State Director of Local Finance.

Section 3. That the interfund loan may be renewed or extended as permitted by law.

Section 4. That, after the transfer of the interfund loan, and for each year that the loan is outstanding, the Local Government shall prepare an annual budget in a form consistent with accepted governmental standards and as approved by the State Director of Local Finance (the "Director".) The budget shall be kept balanced during the life of the loan. The annual budget shall be submitted to the Director immediately upon its adoption; however, it shall not become the official budget for the fiscal year until such budget is approved by the Director in accordance with Title 9, Chapter 21, Tennessee Code Annotated (the "Statutes".) If the Director determines that the budget does not comply with the Statutes, the Governing Body shall adjust its estimates or make additional tax levies sufficient to comply with the Statutes, or as directed by the Director.

Section 5. That all orders or resolutions in conflict with this Resolution are hereby repealed insofar as such conflict exists and this Resolution shall become effective immediately upon its passage and the satisfaction of all conditions referenced in this Resolution.

Duly passed and approved this 13th day of January, 2015.

Sponsor _____

Commissioner _____

Approved _____

County Mayor

Attested _____

County Clerk

RESOLUTION AUTHORIZING THE ISSUANCE, SALE, AND PAYMENT OF BOND ANTICIPATION NOTES NOT TO EXCEED \$500,000

WHEREAS, the Governing Body of Montgomery County, Tennessee (the Local Government) has determined that it is necessary and desirable to provide additional funds for the following public works project (the "Project"); the Veterans Plaza Renovation; and

WHEREAS, the Governing Body has determined that the Project will promote or provide a traditional governmental activity or otherwise fulfill a public purpose; and

WHEREAS, the Local Government intends to issue and sell general obligation bonds (the "Bonds") pursuant to the provisions of Title Nine, Tennessee Code Annotated, to finance the cost of the Project; and

WHEREAS, under the provisions of Parts I, IV, and VI of Title 9, Chapter 21, Tennessee Code Annotated (the "Act"), local governments in Tennessee are authorized to issue and sell interest bearing bond anticipation notes for the purpose of providing funds in anticipation of the issuance of bonds upon the approval of the State Director of Local Finance; and

WHEREAS, the Governing Body finds that it is advantageous to the Local Government to authorize the issuance of bond anticipation notes at this time.

NOW THEREFORE, BE IT RESOLVED, by the Governing Body of Montgomery County Tennessee, as follows:

Section 1. That, for the purpose of providing funds in anticipation of the issuance of the Bonds, the Chief Executive Officer of the Local Government is hereby authorized in accordance with the terms of this resolution, and upon approval of the State Director of Local Finance, to issue an interfund loan not to exceed five hundred thousand dollars (\$500,000).

Section 2. That the interfund loan shall mature not later than two (2) years after the date of issuance. If any of the interfund loan shall remain unpaid at the end of two (2) years from the original issue date, then the unpaid Notes shall be renewed or extended as permitted by law, or retired from the funds of the Local Government or be converted into bonds pursuant to state law, or be otherwise liquidated as approved by the State Director of Local Finance.

Section 3. That the interfund loan may be renewed or extended as permitted by law.

Section 4. That, after the transfer of the interfund loan, and for each year that the loan is outstanding, the Local Government shall prepare an annual budget in a form consistent with accepted governmental standards and as approved by the State Director of Local Finance (the "Director".) The budget shall be kept balanced during the life of the loan. The annual budget shall be submitted to the Director immediately upon its adoption; however, it shall not become the official budget for the fiscal year until such budget is approved by the Director in accordance with Title 9, Chapter 21, Tennessee Code Annotated (the "Statutes".) If the Director determines that the budget does not comply with the Statutes, the Governing Body shall adjust its estimates or make additional tax levies sufficient to comply with the Statutes, or as directed by the Director.

Section 5. That all orders or resolutions in conflict with this Resolution are hereby repealed insofar as such conflict exists and this Resolution shall become effective immediately upon its passage and the satisfaction of all conditions referenced in this Resolution.

Duly passed and approved this 13th day of January, 2015.

Sponsor _____

Commissioner _____

Approved _____ County Mayor

Attested _____

County Clerk

RESOLUTION OF THE MONTGOMERY COUNTY BOARD OF COMMISSIONERS AUTHORIZING THE FINANCE OF A MORBARK TUB GRINDER VIA A CAPITAL LEASE AGREEMENT

WHEREAS, Bi-County Solid Waste (Lessee) desires to enter into a three (3) year Equipment Capital Lease Agreement with John Deere Credit (Lessor), as set forth in Exhibit A, for the purpose of financing the equipment therein described for the total cost specified therein (collectively the "Equipment") and to own such equipment at the end of the lease term. The total equipment cost is \$365,596.00. Total lease amount at end of term is \$382,751.20 and;

WHEREAS, the funding for the Capital Lease agreement (annual lease cost of \$127,583.40) was initially appropriated by way of Bi-County Solid Waste Budget and is reflected in the budget for FY 2014/2015, and:

WHEREAS, pursuant to Section 68-211-906 (5) of the Tennessee Code Annotated, Bi-County Solid Waste is authorized to Acquire, whether by purchase, exchange, gift, devise, lease, the exercise of the power of eminent domain or otherwise, any and all types of property, whether real, personal or mixed, tangible or intangible and whether or not subject to mortgages, liens, charges or other encumbrances and hold, sell, lease, exchange, donate or convey any or all of its properties, facilities or services, whenever the board of directors of the authority shall find such action to be in furtherance of the purposes for which the authority is created;

NOW, THEREFORE, BE IT RESOLVED by the Montgomery County Board of Commissioners assembled in Regular Session on this the 13th day of January, 2015 that the Agreement and Exhibit attached hereto in substantially the same form as Exhibit "A", by and between the Lesssor and the Lessee are hereby approved and the Director (the "Authorized Officer") is hereby authorized and directed to execute said Agreement on behalf of the Lessee. The agreement will be executed for fiscal year 2014-2015.

Duly passed and approved this 13th day of January, 2015.

	Q+ D A	
Sponsor:	The fact	_
Commissioner:	Jos auk	
Appoved:	County Mayor	
Attested:	County Clerk	



Lease Schedule

					0/E				
	FIN	ANC				Lease Schedule No.		030-0061841	-002
						Master Lease Agreer	nent No.	0061841	
Less (Name & A			GOMERY	COUNTY WOODLAW	N, TN 37191				
Less	or:	DEERE 6400 NV	E CREDIT, V 86 th ST, F	INC. O BOX 6600	, JOHNSTON, IA	50131-6600			
					EQUIPME	INT INFORMATION			
Year	Make	Model	E	Equipment De	escription	Serial Numbe	er	Hour Meter	Cash Price
2015	MOR	1200XL	MORBA	RK TUB GRI	NDER	567-580		0	\$570,566.00
						v.			
Equipn Locat		3212 DC	VER RD, V	VOODLAWN	, TN, 37191	OUTSIDE city limits: ☑		MONTGOMER	Y COUNTY
					La	ASE TERM			
Lease Ter	m Start D	ate L	ease Term	End Date	# Of Payments	Lease Payment	*Sa	les/Use Tax	Total Lease Payment
01/1	3/2015		01/13/2	018	36	\$10,631.95		\$0.00	\$10,631.95
*If part of th	ne regular	schedule	d lease pay	ment					
			PAY	MENT TE	RMS		P	AYMENT DU	E AT SIGNING
Due D	ate		ment Due ate		Billing Pe	eriod		ce Lease** yment	\$0.00
13		02/1	3/2015	☑ Monthly	□ Quarterly □ S	emi-Annual 🗆 Annual	**Advance Lease Pavn	•	ncludes the first 0 and last 0

"Master Agreement" shall mean the above referenced Master Lease-Purchase Agreement. "Schedule" shall mean this Lease Schedule. "Lease" shall mean this Schedule and the Master Agreement. All of the terms and conditions set forth in the Master Agreement and any amendment, addendum, schedule or attachment thereto or hereto are hereby incorporated into and made a part of this Schedule.

Lease Payments. Remit the Lease Payments (and applicable sales, use and property taxes) on the dates noted above and all other amounts when due to: DEERE CREDIT, INC., P.O. Box 4450, Carol Stream, IL 60197-4450.

Purchase Option. You may purchase the Equipment at the end of the Lease Term for \$1, provided (1) you are not in default, and (2) we receive all amounts you owe us on or before the Lease Term End Date (the "Purchase Option"). Upon exercise of the Purchase Option, we will (a) transfer to you all of our right, title and interest in such item(s) of Equipment AS-IS, WHERE-IS, WITHOUT ANY WARRANTY AS TO CONDITION OR VALUE, and (b) release our security interest in the Equipment.

Representations and Warranties. You represent and warrant to us, as of the date you signed this Schedule, that (1) the Equipment was selected by you; (2) the Equipment (including all manufacturer manuals and instructions) has been delivered to, and examined by, you; (3) the safe operation and the proper servicing of the Equipment were explained to you; (4) you received the written warranty applicable to the Equipment and understand that your rights under the written warranty may be limited; (5) the Equipment is unconditionally and irrevocably accepted by you as being suitable for its intended use; (6) the Equipment is in good condition and repair (operating and otherwise); (7) the Equipment shall be used only for the purpose indicated herein; (8) all information provided to us by you is true and correct,

You acknowledge and agree that: (1) we did not select, manufacture or supply any of the Equipment; (2) we acquired the Equipment at your direction; (3) you selected the supplier of the Equipment; (4) you are entitled to all manufacturer warranties ("Warranty Rights") and we assign all Warranty Rights to you, to the extent assignable; (5) you may request an accurate and complete statement of the Warranty Rights, including any disclaimers and limitations, directly from the manufacturer; and (6) you assign to us all your rights (but none of your obligations) under all purchase orders, purchase agreements or similar documents relating to the Equipment. You waive all rights and remedies conferred upon a lessee under Sections 508 - 522 of Article 2A of the Uniform Commercial Code.

Miscellaneous. You agree that we can access any information regarding the location, maintenance, operation and condition of the Equipment, and you irrevocably authorize anyone in possession of such information to provide all of that information to us upon our request. You also agree to not disable or otherwise interfere with any information-gathering or transmission device within or attached to the Equipment. You permit us to monitor and record telephone conversations between you and us. By providing any telephone number, including a mobile phone number, to us, any of our affiliates or any debt collectors we retain, we, such affiliates and such retained debt collectors can contact you using that number, including calls using an automatic dialing and announcing device and prerecorded calls, and that such calls are not "unsolicited" under state or federal law. All of our rights under each Lease shall remain in effect after the expiration of the Lease Term or termination of the Schedule.

Lease Schedule

Lease Schedule No.	030-0061841-002
Master Lease Agreement No.	0061841

BY SI	IGNING TH	IIS SCHEDULE, YOU AGREE TO ALL OF THE TE	RM	S AND CONDITIC	ONS OF THIS SCHEDULE AND THE MASTER AGREEMENT.
LES	SSEE	MONTGOMERY COUNTY 3212 DOVER RD WOODLAWN, TN 37191		LESSOR	DEERE CREDIT, INC. 6400 NW 86 th ST, PO BOX 6600 JOHNSTON, IA 50131-6600
Ву:	PETER RI DIRECTO	EED , EXECUTIVE R		Ву:	
Date:	uþ-			Date:	

Montgomery County

Compound Period Monthly

Nominal Annual Rate: 3.000 %

CASH FLOW DATA

-	Event	Date	Amount	Number	Period	End Date
1	Loan	01/13/2015	365,596.00	1		
2	Payment	02/13/2015	10,631.95	36	Monthly	01/13/2018
3	Payment	02/13/2018	1.00	1	•	

AMORTIZATION SCHEDULE - Normal Amortization

	Date	Payment	Interest	Principal	Balance
Loan	01/13/2015				365,596.00
1	02/13/2015	10,631.95	913.99	9,717.96	355,878.04
2	03/13/2015	10,631.95	889.70	9,742.25	346,135.79
3	04/13/2015	10,631.95	865.34	9,766.61	336,369.18
4	05/13/2015	10,631.95	840.92	9,791.03	326,578.15
5	06/13/2015	10,631.95	816.45	9,815.50	316,762.65
6	07/13/2015	10,631.95	791.91	9,840.04	306,922.61
7	08/13/2015	10,631,95	767.31	9,864.64	297,057.97
, 8	09/13/2015	10,631.95	742.64	9,889.31	287,168.66
9	10/13/2015	10,631.95	717.92	9,914.03	277,254.63
10	11/13/2015	10,631.95	693.14	9,938.81	267,315.82
11	12/13/2015	10,631.95	668,29	9,963.66	257,352.16
2015 To	tals	116,951.45	8,707.61	108,243.84	
12	01/13/2016	10,631.95	643.38	9,988.57	247,363.59
13	02/13/2016	10,631.95	618.41	10,013.54	237,350.05
14	03/13/2016	10,631.95	593,38	10,038.57	227,311.48
15	04/13/2016	10,631.95	568.28	10,063.67	217,247.81
16	05/13/2016	10,631.95	543.12	10,088.83	207,158.98
17	06/13/2016	10,631.95	517.90	10,114.05	197,044.93
18	07/13/2016	10,631.95	492.61	10,139.34	186,905.59
19	08/13/2016	10,631.95	467.26	10,164.69	176,740.90
20	09/13/2016	10,631.95	441.85	10,190.10	166,550.80
21	10/13/2016	10,631.95	416.38	10,215.57	156,335.23
22	11/13/2016	10,631.95	390.84	10,241.11	146,094.12
23	12/13/2016	10,631.95	365.24	10,266.71	135,827.41
2016 To	tals	127,583.40	6,058.65	121,524.75	
24	01/13/2017	10,631.95	339.57	10,292.38	125,535.03
25	02/13/2017	10,631.95	313.84	10,318.11	115,216.92
26	03/13/2017	10,631.95	288.04	10,343.91	104,873.01
27	04/13/2017	10,631.95	262.18	10,369.77	94,503.24
28	05/13/2017	10,631.95	236.26	10,395.69	84,107.55
29	06/13/2017	10,631.95	210.27	10,421.68	73,685.87
30	07/13/2017	10,631.95	184.21	10,447.74	63,238.13

Montgomery County

Date	Payment	Interest	Principal	Balance
31 08/13/2017	10,631.95	158.10	10,473.85	52,764.28
32 09/13/2017	10,631.95	131.91	10,500.04	42,264.24
33 10/13/2017	10,631.95	105.66	10,526.29	31,737.95
34 11/13/2017	10,631.95	79.34	10,552.61	21,185.34
35 12/13/2017	10,631.95	52.96	10,578.99	10,606.35
2017 Totals	127,583.40	2,362.34	125,221.06	
36 01/13/2018	10,631.95	26.52	10,605.43	0.92
37 02/13/2018	1.00	0.08	0,92	0.00
2018 Totals	10,632.95	26.60	10,606.35	
Grand Totals	382,751.20	17,155.20	365,596.00	



Amortization Schedule

(Name & Address) 3 Lessor: 6	3212 DOVER RD, WOOI DEERE CREDIT, INC. 5400 NW 86 th ST, PO BC 3.00% Date:	NTY DLAWN, TN 37191	ase-Purchase Agreem	ent No. 0	061841				
(Name & Address) 3 Lessor: 6 Nominal Annual Rate: 6 Payment Number: 7	3212 DOVER RD, WOOI DEERE CREDIT, INC. 5400 NW 86 th ST, PO BC 3.00% Date:	DLAWN, TN 37191 X 6600, JOHNSTON, IA 50	0131-6600						
Lessor: Nominal Annual Rate: Payment Number:	DEERE CREDIT, INC. 5400 NW 86 th ST, PO BC 3.00% Date:	X 6600, JOHNSTON, IA 50	0131-6600		MONTGOMERY COUNTY 3212 DOVER RD, WOODLAWN, TN 37191				
Nominal Annual Rate:	3.00% Date:		0131-6600	DEERE CREDIT, INC. 6400 NW 86 th ST, PO BOX 6600, JOHNSTON, IA 50131-6600					
Payment Number:	Date:	Lana Damanta I							
	and the second sec	Lease Payment:	Interest:	Princi	ipal:	Principal Balance:			
1	01/13/2015	Loudot Lynnonia				365,596.00			
-	02/13/2015	10,631.95	914.00	9.	717.95	355,878.05			
2	03/13/2015	10,631.95	889.70		742.25	346,135.80			
3	04/13/2015	10,631.95	865.34		766.61	336,369.19			
4	05/13/2015	10,631.95	840.93		791.02	326,578.17			
5	06/13/2015	10,631.95	816.45		815.50	316,762.67			
6	07/13/2015	10,631.95	791.91	,	840.04	306,922.63			
7	08/13/2015	10,631.95	767.31		864.64	297,057.99			
8	09/13/2015	10,631.95	742.65		889.30	287,168.69			
9	10/13/2015	10,631.95	717.93		914.02	277,254.67			
10	11/13/2015	10,631.95	693.14		938.81	267,315.86			
11	12/13/2015	10,631.95	668.29	,	963.66	257,352.20			
12	01/13/2016	10,631.95	643.38		988.57	247,363.63			
13	02/13/2016	10,631.95	618.41		013.54	237,350.09			
14	03/13/2016	10,631.95	593.38	10,	038.57	227,311.52			
15	04/13/2016	10,631.95	568.28	10,	063.67	217,247.85			
16	05/13/2016	10,631.95	543.12	10,	088.83	207,159.02			
17	06/13/2016	10,631.95	517.90	10,	114.05	197,044.97			
18	07/13/2016	10,631.95	492.62	10,	139.33	186,905.64			
19	08/13/2016	10,631.95	467.27	10,	164.68	176,740.96			
20	09/13/2016	10,631.95	441.85	10,	190.10	166,550.86			
21	10/13/2016	10,631.95	416.38	10,	215.57	156,335.29			
22	11/13/2016	10,631.95	390.84	10,	241.11	146,094.18			
23	12/13/2016	10,631.95	365.24	10,	266.71	135,827.47			
24	01/13/2017	10,631.95	339.57	10,	292.38	125,535.09			
25	02/13/2017	10,631.95	313.84	10,	318.11	115,216.98			
26	03/13/2017	10,631.95	288.04	10,	343.91	104,873.07			
27	04/13/2017	10,631.95	262.18	10,	369.77	94,503.30			
28	05/13/2017	10,631.95	236.26	10,	395.69	84,107.61			
29	06/13/2017	10,631.95	210.27	10,	421.68	73,685.93			
30	07/13/2017	10,631.95	184.22	10,	447.73	63,238.20			
31	08/13/2017	10,631.95	158.10	10,	473.85	52,764.35			
32	09/13/2017	10,631.95	131.91		500.04	42,264.31			

Universal Tax Exempt Muni-Standard Package

App 11857382

33	10/13/2017	10,631.95	105.66	10,526.29	31,738.02
34	11/13/2017	10,631.95	79.35	10,552.60	21,185.42
35	12/13/2017	10,631.95	52.96	10,578.99	10,606.43
36	01/13/2018	10,631.95	26.52	10,605.43	1.00
37	01/13/2018	1.00	0.00	1.00	0.00
Grand Totals		382,751.20	17,155.20	365,596.00	
LESSEE 3212 DOV	DMERY COUNTY /ER RD, WN, TN 37191		LESSOR 6400 N.	E CREDIT, INC. W.86 th STREET, PO BOX 6 FON, IA 50131-6600	3600
By: PETER REED , E DIRECTOR	XECUTIVE		By:		
Date:			Date:		

1

(LETTERHEAD OF LESSEE'S COUNSEL)

(Date) _____

Deere Credit, Inc. PO Box 6600 Johnston, IA 50131-6600

RE: Master Lease-Purchase Agreement No. 0061841 dated 01/13/2015 (the "Master Lease") and Lease Schedule No. 030-0061841-002 dated 01/13/2015 (the "Lease Schedule"), and entered into between MONTGOMERY COUNTY ("Lessee") and Deere Credit, Inc., its successors and assigns ("Lessor") (The Master Lease and the Lease Schedule are hereinafter collectively referred to as the "Lease").

Gentlemen and Ladies:

I have acted as counsel to Lessee in connection with the execution and delivery of the Lease by Lessee and, in this capacity, I have reviewed a duplicate original or certified copy of the Lease and such other documents and instruments as I have deemed necessary or appropriate. As counsel for Lessee, I have made such factual inquiries, and have examined or caused to be examined such questions of law as I have considered necessary or appropriate for the purposes of this opinion. Based upon such inquiries, examination and review, I am of the opinion that:

(a) Lessee is the entity indicated on the face of the Lease and is a political subdivision of the state in which it is located. Lessee is duly organized and existing under the Constitution and laws of said state, and is authorized to enter into and to carry out its obligations under the Lease.

(b) Lessee has complied fully with all applicable law governing open meetings, public bidding and appropriations required in connection with the Lease and the acquisition of the Equipment.

(c) The Lease has been duly authorized, executed and delivered by Lessee in accordance with all applicable laws, rules and regulations. The Lease is a valid, legal, binding agreement, enforceable in accordance with its terms, except as limited by laws of general application affecting the enforcement of creditors' rights.

(d) The person signing the Lease (1) has the authority to do so, (2) is acting with the full authorization of Lessee's governing body, and (3) holds the office indicated below their signature. The signature of the person signing the Lease is genuine.

(e) The execution of the Lease and the appropriation of funds to meet its obligations thereunder do not result in the violation of any constitutional, statutory or other limitation relating to the manner, form or amount of indebtedness which may be incurred by Lessee.

(f) The Lease does not constitute a debt of Lessee under applicable state law or a pledge of the tax or general revenues of Lessee.

[LESSEE COUNSEL]

By: _____



Physical Damage/Liability Insurance

FINANCIAL		Lease Schedule No.	030-0061841-002
		Master Lease Agreement No.	0061841
Lessee: (Name & Address)	MONTGOMERY COUNTY 3212 DOVER RD, , WOODLAWN, TN 37191		
Lessor:	DEERE CREDIT, INC. 6400 NW 86 th ST, PO BOX 6600, JOHNSTON, IA 50131	-6600	
	0400 NW 80 31, FO BOX 8000, 30111310N, IX 30131	-0000	
	SURANCE on the above referenced Lease Sci		bove referenced Master Lease
Name of Agency:	Il be provided by the following insurance agence		none Number of Agency:
Mailing Address o	of Agency	Fa	ax Number of Agency
Name of Agency:	AMAGE INSURANCE on the Schedule will be	provided by the following agend	cy: hone Number of Agency:
2 0			
Mailing Address o	f Agency	Fa	ax Number of Agency
	If an insurance certificate is available, it show	uld be provided in place of the a	bove information
must at all time occurrence, nar	Deere Cred Its Success 6400 NW 8 Johnston, I/ d agrees and understands that, pursuant to the pro- is (1) maintain public liability insurance, covering p ning us (and our successors and assigns) as add	ors &/or Assigns 6 th St A 50131 ovisions of Section 6 of the Master personal injury and property dama itional insured; and (2) keep the E	ge for not less than \$1,000,000 per guipment insured against all risks of
physical damag	e for no less than its Principal Balance (as such te sors and assigns) as sole loss payee.	rm is defined in Section 7 of the M	laster Lease Agreement), naming us
LESSEE 32	ONTGOMERY COUNTY 12 DOVER RD OODLAWN, TN 37191		
	REED , EXECUTIVE OR		
Date:			
	Office	Use Only	
Contact Date(s):		Contact Name:	
Liability Insurance	e Company Policy #:	Liability Insurance Explration Dat	e
Liability Limits:		Notes:	
Physical Damage	Insurance Company and Policy #	Physical Damage Insurance Expin	ration Date
Insured Value:		Notes:	
Loss Payee Deer	e Credit, Inc.? ill Be Added	Verified By:	

John Deere Financial Direct Pay-Recurring Enrollment

For Credit Card accounts and Installment Loans Fax 800-826-9527 Or Mail: John Deere Financial, Attn: Payment Specialist, PO Box 5327, Madison, WI 53705	
Lease Fax to 800-254-0020 Or Mail: John Deere Financial, Attn: Lease Dept, PO Box 6600, Johnston, IA 50131-6600	

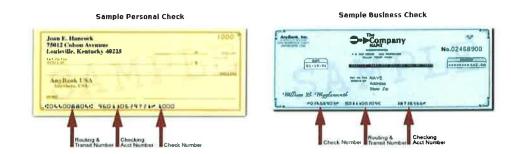
Eligibility

Your account with John Deere Financial must be current in order to enroll for the Direct-Pay Recurring payment option. Your account with your financial institution must allow automatic withdrawals.

How to Enroll

Complete and sign the authorization form below. Please be sure to provide all information requested.

Bank & account information, whether it is a saving or checking account. For the typical checking accounts, the account information is located similar to the sample business or personal checks below:



JOHN DEERE FINANCIAL DIRECT PAY-RECURRING AUTHORIZATION FORM

My signature below authorizes Deere Credit Services, Inc. and its affiliates, (the Company), to initiate debit entries to the checking/savings account below for the regularly scheduled payments or other amounts that I may owe the Company. This authorization is to remain in full force and effect until canceled by the Company, or by written notification from me, given in such time and manner as to allow the Company a reasonable opportunity to act upon it.

If your account is closed due to an Add-On transaction, consolidation or corrected loan agreement and you have Direct Pay-Recurring, your enrollment and banking information will be transferred to your new account.

Bank Name	John Deere Financial Account Number
Bank City & State	Name on John Deere Financial Account
Name on Bank Account	Social Security Number/Federal Tax ID
9 digit Bank Routing and Transit #	Type of Account: Checking Savings
Bank Account Number	I request Direct Pay Recurring to begin with my payment due/

ct Pay Recurring.

Bank Account Owner Signature Date Bank Account Owner Phone Number

RESOLUTION OF THE MONTGOMERY COUNTY BOARD OF COMMISSIONERS AUTHORIZING THE FINANCE OF A JOHN DEERE DOZER VIA A CAPITAL LEASE AGREEMENT

WHEREAS, Bi-County Solid Waste (Lessee) desires to enter into a three (3) year Equipment Capital Lease Agreement with John Deere Credit (Lessor), as set forth in Exhibit A, for the purpose of financing the equipment therein described for the total cost specified therein (collectively the "Equipment") and to own such equipment at the end of the lease term. The total equipment cost is \$485,425.00. Total lease amount at end of term is \$508,234.24 and;

WHEREAS, the funding for the Capital Lease agreement (annual lease cost of \$169,411.08) was initially appropriated by way of Bi-County Solid Waste Budget and is reflected in the budget for FY 2014/2015, and:

WHEREAS, pursuant to Section 68-211-906 (5) of the Tennessee Code Annotated, Bi-County Solid Waste is authorized to Acquire, whether by purchase, exchange, gift, devise, lease, the exercise of the power of eminent domain or otherwise, any and all types of property, whether real, personal or mixed, tangible or intangible and whether or not subject to mortgages, liens, charges or other encumbrances and hold, sell, lease, exchange, donate or convey any or all of its properties, facilities or services, whenever the board of directors of the authority shall find such action to be in furtherance of the purposes for which the authority is created;

NOW, THEREFORE, BE IT RESOLVED by the Montgomery County Board of Commissioners assembled in Regular Session on this the 13th day of January, 2015 that the Agreement and Exhibit attached hereto in substantially the same form as Exhibit "A", by and between the Lesssor and the Lessee are hereby approved and the Director (the "Authorized Officer") is hereby authorized and directed to execute said Agreement on behalf of the Lessee. The agreement will be executed for fiscal year 2014-2015.

Duly passed and approved this 13th day of January, 2015.

Sponsor:	Yet find
Commissioner:	One / auch
	Jui rouss
Appoved:	County Mayor
Attested:	County Clerk

.



Lease Schedule

					1				
FINANCIAL						Lease Schedule No.	1.5	030-0061841-001	
						Master Lease Agree	ment No.		
Lessee: (Name & Address) 3212 DOVER RD, , WOODLAWN, TN 37191					N, TN 37191				
Lessor: DEERE CREDIT, INC. 6400 NW 86 th ST, PO BOX 6600, JOHNSTON,), JOHNSTON, IA :	50131-6600			
14.1	6 5	Î.			EQUIPME	NT INFORMATION		te ju	
Year	Make	Model	E	Equipment Description		Serial Number		Hour Meter	Cash Price
2010	JD	1050JT	CRAWL	ER DOZER		LU1050J0110	68	857	\$485,425.00
Equipment Location		3212 DO	3212 DOVER RD, WOODLAWN, TN, 37191			OUTSIDE city limits:	MONTGOMERY COUNTY		COUNTY
					LE	ASE TERM			
Lease Term Start Da		ate Lease Term End Date		# Of Payments	Lease Payment	*Sales/Use Tax		Total Lease Payment	
01/1	01/13/2015 01/13/20		2018	36	\$14,117.59	\$0.00		\$14,117.59	
*If part of t	he regular	scheduled	lease pay	ment					
			ΡΑΥ	MENT TE	RMS			PAYMENT DUE	AT SIGNING
Due Date			1 ^{at} Payment Due Billing Pe			eriod	Advance Lease** Payment \$0.		\$0.00
13		02/13/2015 🗹 Monthly		Quarterly S	Quarterly 🗆 Semi-Annual 🗆 Annual		Lease Payment in ment(s)	cludes the first 0 and last 0	

"Master Agreement" shall mean the above referenced Master Lease-Purchase Agreement. "Schedule" shall mean this Lease Schedule. "Lease" shall mean this Schedule and the Master Agreement. All of the terms and conditions set forth in the Master Agreement and any amendment, addendum, schedule or attachment thereto or hereto are hereby incorporated into and made a part of this Schedule.

Lease Payments. Remit the Lease Payments (and applicable sales, use and property taxes) on the dates noted above and all other amounts when due to: DEERE CREDIT, INC., P.O. Box 4450, Carol Stream, IL 60197-4450.

Purchase Option. You may purchase the Equipment at the end of the Lease Term for \$1, provided (1) you are not in default, and (2) we receive all amounts you owe us on or before the Lease Term End Date (the "Purchase Option"). Upon exercise of the Purchase Option, we will (a) transfer to you all of our right, title and interest in such item(s) of Equipment AS-IS, WHERE-IS, WITHOUT ANY WARRANTY AS TO CONDITION OR VALUE, and (b) release our security interest in the Equipment.

Representations and Warranties. You represent and warrant to us, as of the date you signed this Schedule, that (1) the Equipment was selected by you; (2) the Equipment (including all manufacturer manuals and instructions) has been delivered to, and examined by, you; (3) the safe operation and the proper servicing of the Equipment were explained to you; (4) you received the written warranty applicable to the Equipment and understand that your rights under the written warranty may be limited; (5) the Equipment is unconditionally and irrevocably accepted by you as being suitable for its intended use; (6) the Equipment is in good condition and repair (operating and otherwise); (7) the Equipment shall be used only for the purpose indicated herein; (8) all information provided to us by you is true and correct.

You acknowledge and agree that: (1) we did not select, manufacture or supply any of the Equipment; (2) we acquired the Equipment at your direction; (3) you selected the supplier of the Equipment; (4) you are entitled to all manufacturer warranties ("Warranty Rights") and we assign all Warranty Rights to you, to the extent assignable; (5) you may request an accurate and complete statement of the Warranty Rights, including any disclaimers and limitations, directly from the manufacturer; and (6) you assign to us all your rights (but none of your obligations) under all purchase orders, purchase agreements or similar documents relating to the Equipment. You waive all rights and remedies conferred upon a lessee under Sections 508 - 522 of Article 2A of the Uniform Commercial Code.

Miscellaneous. You agree that we can access any information regarding the location, maintenance, operation and condition of the Equipment, and you irrevocably authorize anyone in possession of such information to provide all of that information to us upon our request. You also agree to not disable or otherwise interfere with any information-gathering or transmission device within or attached to the Equipment. You permit us to monitor and record telephone conversations between you and us. By providing any telephone number, including a mobile phone number, to us, any of our affiliates or any debt collectors we retain, we, such affiliates and such retained debt collectors can contact you using that number, including calls using an automatic dialing and announcing device and prerecorded calls, and that such calls are not "unsolicited" under state or federal law. All of our rights under each Lease shall remain in effect after the expiration of the Lease Term or termination of the Schedule.

Lease Schedule

Lease Schedule No.	030-0061841-001
Master Lease Agreement No.	0061841

BY SIGNING THIS SCHEDULE, YOU AGREE TO ALL OF THE TERMS AND CONDITIONS OF THIS SCHEDULE AND THE MASTER AGREEMENT.					
LES	SEE	MONTGOMERY COUNTY 3212 DOVER RD WOODLAWN, TN 37191		LESSOR	DEERE CREDIT, INC. 6400 NW 86 th ST, PO BOX 6600 JOHNSTON, IA 50131-6600
By:	PETER RI DIRECTO	EED, EXECUTIVE R		Ву:	
Date:	вþ.			Date:	



Amortization Schedule

FINA	NCIAL	Lease Sche		030-0061841-001		
			se-Purchase Agreement No.	0061841		
Lessee: (Name & Address)	MONTGOMERY COU 3212 DOVER RD, WOOD	NTY				
Lessor:	DEERE CREDIT, INC.	X 6600, JOHNSTON, IA 501	31-6600			
Nominal Annual Rate:	3.00%					
Payment Number:	Date:	Lease Payment:	Interest: Pi	rincipal:	Principal Balance:	
Lease	01/13/2015				485,455.00	
1	02/13/2015	14,117.59	1,213.64	12,903.95	472,551.05	
2	03/13/2015	14,117.59	1,181.38	12,936.21	459,614.84	
3	04/13/2015	14,117.59	1,149.04	12,968.55	446,646.29	
4	05/13/2015	14,117.59	1,116.62	13,000.97	433,645.32	
5	06/13/2015	14,117.59	1,084.11	13,033.48	420,611.84	
6	07/13/2015	14,117.59	1,051.53	13,066.06	407,545.78	
7	08/13/2015	14,117.59	1,018.86	13,098.73	394,447.05	
8	09/13/2015	14,117.59	986.12	13,131.47	381,315.58	
9	10/13/2015	14,117.59	953.29	13,164.30	368,151.28	
10	11/13/2015	14,117.59	920.38	13,197.21	354,954.07	
11	12/13/2015	14,117.59	887.39	13,230.20	341,723.87	
12	01/13/2016	14,117.59	854.31	13,263.28	328,460.59	
13	02/13/2016	14,117.59	821.15	13,296.44	315,164.15	
14	03/13/2016	14,117.59	787.91	13,329.68	301,834.47	
15	04/13/2016	14,117.59	754.59	13,363.00	288,471.47	
16	05/13/2016	14,117.59	721.18	13,396.41	275,075.06	
17	06/13/2016	14,117.59	687.69	13,429.90	261,645.16	
18	07/13/2016	14,117.59	654.11	13,463.48	248,181.68	
19	08/13/2016	14,117.59	620.45	13,497.14	234,684.54	
20	09/13/2016	14,117.59	586.71	13,530.88	221,153.66	
21	10/13/2016	14,117.59	552.88	13,564.71	207,588.95	
22	11/13/2016	14,117.59	518.97	13,598.62	193,990.33	
23	12/13/2016	14,117.59	484.98	13,632.61	180,357.72	
24	01/13/2017	14,117.59	450.89	13,666.70	166,691.02	
25	02/13/2017	14,117.59	416.73	13,700.86	152,990.16	
26	03/13/2017	14,117.59	382.48	13,735.11	139,255.05	
27	04/13/2017	14,117.59	348.14	13,769.45	125,485.60	
28	05/13/2017	14,117.59	313.71	13,803.88	111,681.72	
29	06/13/2017	14,117.59	279.20	13,838.39	97,843.33	
30	07/13/2017	14,117.59	244.61	13,872.98	83,970.35	
31	08/13/2017	14,117.59	209.93	13,907.66	70,062.69	
32	09/13/2017	14,117.59	175.16	13,942.43	56,120.26	
33	10/13/2017	14,117.59	140.30	13,977.29	42,142.97	
34	11/13/2017	14,117.59	105.36	14,012.23	28,130.74	
35	12/13/2017	14,117.59	70.33	14,047.26	14,083.48	
36	01/13/2018	14,117.59	35.21	14,082.38	1.10	
37	01/13/2018	1.00	0.10-	1.10	0.00	
Grand Totals	01/15/2010	508,234.24	22,779.24	485,455.00	0.00	
LESSEE 3212 DOV	VN, TN 37191		LESSOR DEERE CREDIT 6400 N.W.86 th STI JOHNSTON, IA 50 By:	REET, PO BOX 6	3600	
ate: 📫			Date:			

(LETTERHEAD OF LESSEE'S COUNSEL)

(Date)

Deere Credit, Inc. PO Box 6600 Johnston, IA 50131-6600

RE: Master Lease-Purchase Agreement No. 0061841 dated 01/13/2015 (the "Master Lease") and Lease Schedule No. 030-0061841-001 dated 01/13/2015 (the "Lease Schedule"), and entered into between MONTGOMERY COUNTY ("Lessee") and Deere Credit, Inc., its successors and assigns ("Lessor") (The Master Lease and the Lease Schedule are hereinafter collectively referred to as the "Lease").

Gentlemen and Ladies:

I have acted as counsel to Lessee in connection with the execution and delivery of the Lease by Lessee and, in this capacity, I have reviewed a duplicate original or certified copy of the Lease and such other documents and instruments as I have deemed necessary or appropriate. As counsel for Lessee, I have made such factual inquiries, and have examined or caused to be examined such questions of law as I have considered necessary or appropriate for the purposes of this opinion. Based upon such inquiries, examination and review, I am of the opinion that:

(a) Lessee is the entity indicated on the face of the Lease and is a political subdivision of the state in which it is located. Lessee is duly organized and existing under the Constitution and laws of said state, and is authorized to enter into and to carry out its obligations under the Lease.

(b) Lessee has complied fully with all applicable law governing open meetings, public bidding and appropriations required in connection with the Lease and the acquisition of the Equipment.

(c) The Lease has been duly authorized, executed and delivered by Lessee in accordance with all applicable laws, rules and regulations. The Lease is a valid, legal, binding agreement, enforceable in accordance with its terms, except as limited by laws of general application affecting the enforcement of creditors' rights.

(d) The person signing the Lease (1) has the authority to do so, (2) is acting with the full authorization of Lessee's governing body, and (3) holds the office indicated below their signature. The signature of the person signing the Lease is genuine.

(e) The execution of the Lease and the appropriation of funds to meet its obligations thereunder do not result in the violation of any constitutional, statutory or other limitation relating to the manner, form or amount of indebtedness which may be incurred by Lessee.

(f) The Lease does not constitute a debt of Lessee under applicable state law or a pledge of the tax or general revenues of Lessee.

[LESSEE COUNSEL]

Ву:_____



Physical Damage/Liability Insurance

FINANCIAL		Lease Schedule No.	030-0061841-001			
		Master Lease Agreement No.	0061841			
Lessee: (Name & Address)						
Lessor:	r: DEERE CREDIT, INC. 6400 NW 86 th ST, PO BOX 6600, JOHNSTON, IA 50131-6600					
	ISURANCE on the above referenced Lease	Schedule (the "Schedule") to the a	above referenced Master Lease			
Name of Agency	ill be provided by the following insurance age		hone Number of Agency:			
Mailing Address	of Agency	F	ax Number of Agency			
PHYSICAL D	AMAGE INSURANCE on the Schedule will	be provided by the following agen	cy:			
Name of Agency		P	hone Number of Agency:			
Mailing Address	of Agency	F	ax Number of Agency			
	If an insurance certificate is available, it s	hould be provided in place of the a	above information			
	ADDITIONAL INS	SURED and LOSS PAYEE:				
		redit, Inc.				
	6400 NM	essors &/or Assigns / 86 th St				
	Johnstor	n, IA 50131				
The undersigne	ed agrees and understands that, pursuant to the	provisions of Section 6 of the Maste	r Lease Agreement, the undersigned			
occurrence, na	es (1) maintain public liability insurance, coverir ming us (and our successors and assigns) as a	dditional insured; and (2) keep the E	quipment insured against all risks of			
physical damag	ge for no less than its Principal Balance (as such ssors and assigns) as sole loss payee.	term is defined in Section 7 of the I	Master Lease Agreement), naming us			
	IONTGOMERY COUNTY	1				
LEGGEL	212 DOVER RD /OODLAWN, TN 37191					
	By: PETER REED, EXECUTIVE					
DIRECT	DIRECTOR					
Date: 📫						
Office Use Only						
Contact Date(s):	Contact Date(s): Contact Name:					
Liability Insuran	Liability Insurance Company Policy #: Liability Insurance Expiration Date					
Liability Limits:		Notes:				
Physical Damag	e Insurance Company and Policy #	Physical Damage Insurance Expiration Date				
Insured Value:		Notes:				
Loss Payee Deer	re Credit, Inc.? /ill Be Added	Verified By:				

John Deere Financial Direct Pay-Recurring Enrollment

For Credit Card accounts and Installment Loans Fax 800-826-9527 Or Mail: John Deere Financial, Attn: Payment Specialist, PO Box 5327, Madison, WI 53705 Lease Fax to 800-254-0020 Or Mail: John Deere Financial, Attn: Lease Dept, PO Box 6600, Johnston, IA 50131-6600

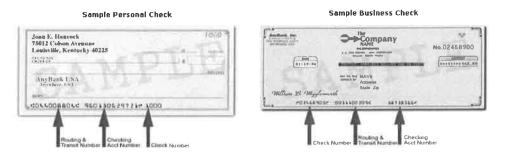
Eligibility

Your account with John Deere Financial must be current in order to enroll for the Direct-Pay Recurring payment option. Your account with your financial institution must allow automatic withdrawals.

How to Enroll

Complete and sign the authorization form below. Please be sure to provide all information requested.

Bank & account information, whether it is a saving or checking account. For the typical checking accounts, the account information is located similar to the sample business or personal checks below:



JOHN DEERE FINANCIAL DIRECT PAY-RECURRING AUTHORIZATION FORM

My signature below authorizes Deere Credit Services, Inc. and its affiliates, (the Company), to initiate debit entries to the checking/savings account below for the regularly scheduled payments or other amounts that I may owe the Company. This authorization is to remain in full force and effect until canceled by the Company, or by written notification from me, given in such time and manner as to allow the Company a reasonable opportunity to act upon it.

If your account is closed due to an Add-On transaction, consolidation or corrected loan agreement and you have Direct Pay-Recurring, your enrollment and banking information will be transferred to your new account.

John Deere Financial Account Number		
Name on John Deere Financial Account		
Social Security Number/Federal Tax ID		
Type of Account: Checking Savings		
I request Direct Pay Recurring to begin with my payment due//		

I understand any payment due prior to the month I requested above, must be made in order to be eligible for Direct Pay Recurring.

Bank Account Owner Signature Date

Bank Account Owner Phone Number

Federal/State Agency and Indian Tribe **Claim for Exemption of** State and Local Sales/Use Tax

Purchaser

Name: Montgomery County	
Address: 3212 Dover RD, Woodlawn TN 37191	
ID Number (If Applicable):	
Seller	
Name: Deere Credit Inc.	
Address: 6400 NW 86 th St. Johnston, IA 50131	
Exemption Number (if applicable):	c
Reason for Exemption: Governmental Entity	
Description of Item Being Purchased:	
2010 JD 1050JT CRAWLER DOZER	LU1050J011068
By signing below, purchaser certifies that the items being purchased are exemp	of from state and local sales tax.
By:	
Title:	

Date: _____

Telephone Number:

RESOLUTION INCREASING FUNDING CONTRIBUTION FOR THE MONTGOMERY COUNTY LIBRARY

WHEREAS, the Montgomery County Government supports the operations of the Montgomery County Library ("the Library"); and

WHEREAS, the Library contribution passed in the 2014-2015 fiscal year budget is insufficient to fund the current salaries of the Library by \$3,541.18.

NOW, THEREFORE, BE IT RESOLVED by the Montgomery County Board of Commissioners assembled in regular session this 13th day of January, 2015, that the Library Contribution be increased by \$3,541.18.

Duly passed and approved this 13th day of January, 2015.

Sponsor _____

Commissioner _____

Approved _____

County Mayor

Attested _____

County Clerk